City of Piedmont COUNCIL AGENDA REPORT

DATE:	June 21, 2021
TO:	Mayor and Council
FROM:	Sara Lillevand, City Administrator
SUBJECT:	Consideration of a Resolution Setting Forth Areas of Unlawful Parking in Accordance with City Code Section 11.47 (e)

RECOMMENDATION

Approve the attached resolution setting forth areas of unlawful parking (no parking zones) within Piedmont pursuant to City Code Section 11.47 (e).

BACKGROUND

Section 11.47 (e) of the City Code makes it unlawful for the operator of any vehicle to stop, stand, park, or leave standing their vehicle, "In any area established by resolution of the Council as a no-parking area, when such area is indicated by appropriate signs or by red paint upon the curb surface." The fine for violating this subsection is set annually by the City Council during the budget process and currently is \$71 for the first violation and \$86 for the second and subsequent violations in a calendar year.

In an effort to increase transparency and consolidate the listing of no-parking areas designated by the Council, in accordance with this section, staff proposes to use the Red Curb No Parking map, which details areas or unlawful parking across Piedmont, and serves as the definitive listing of no parking areas within the City. The attached resolution, which has the Red Curb No Parking map dated June 2021 as an exhibit, will accomplish the task.

To ensure the public is informed of the areas deemed no-parking areas, the resolution requires the Red Curb No Parking Map to be conspicuously posted on the City's web site and available for public review in City Hall. Pursuant to the City Code, should there be a need to include additional no parking areas pursuant to Section 11.47 (e), any such additional areas will have to be approved by the Council via an updated resolution.

By: John O. Tulloch, Assistant City Administrator/City Clerk

RESOLUTION NO.

A RESOLUTION SETTING FORTH NO PARKING AREAS WITHIN THE CITY OF PIEDMONT PURSUANT TO CITY CODE SECTION 11.47 (e)

WHEREAS, Section 11.47 of the Piedmont City Code establishes areas within Piedmont in which it is unlawful to park a motor vehicle; and

WHEREAS, subsection (e) of Section 11.47 provides that the City Council, by resolution, is authorized to establish areas where vehicle parking is not allowed, and that such "no parking" areas are to be indicated by appropriate signs or by red paint upon the curb surface; and

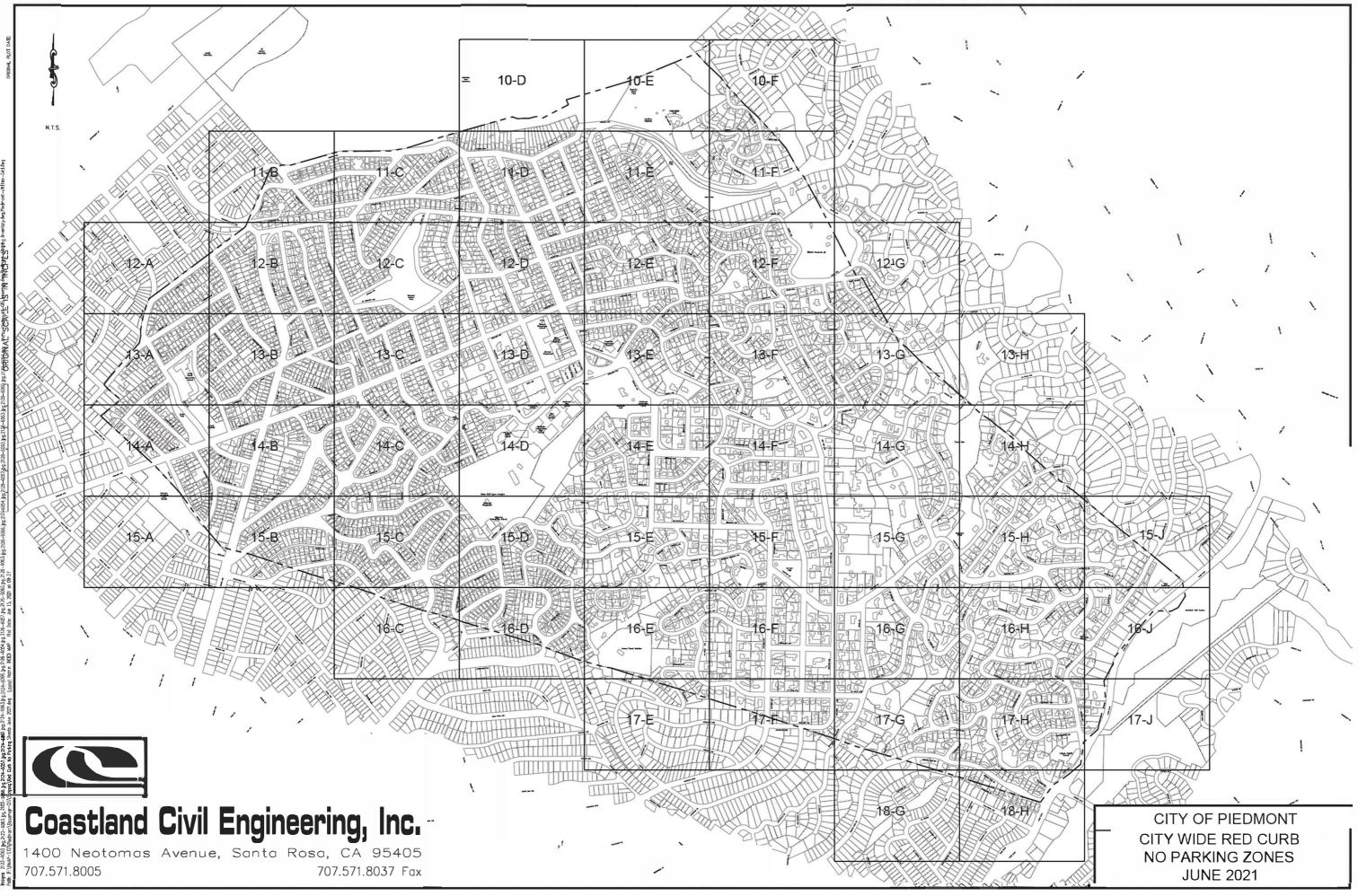
WHEREAS, the Public Works Department and City Engineer maintain a Red Curb No Parking Map, which shows all street striping, including curbs painted red to indicate that parking is not permitted;

NOW, THEREFORE, BE IT RESOLVED that the City Council of the City of Piedmont does hereby resolve, declare, determine, and order as follows:

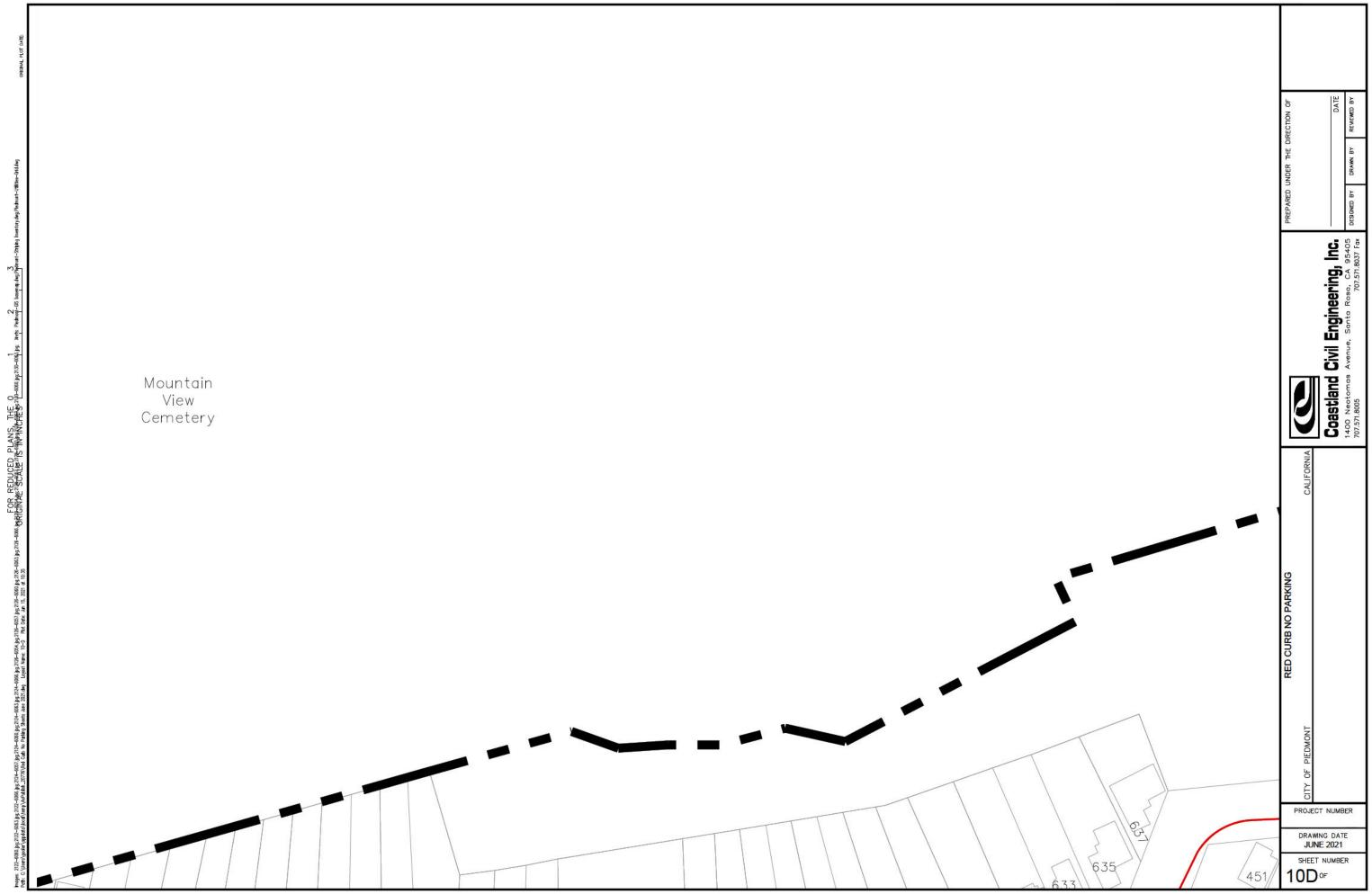
SECTION 1. Pursuant to Section 11.47 (e) of the Piedmont City Code, it shall be unlawful to stop, stand, park or leave standing a vehicle in areas indicated as red curb in the Red Curb No Parking Map maintained by the Public Works Department and City Engineer, dated June 2021 and incorporated in and attached to this resolution as Exhibit A.

SECTION 2. The Red Curb No Parking Map shall be made available for viewing the in City Hall and posted conspicuously on the City's web site.

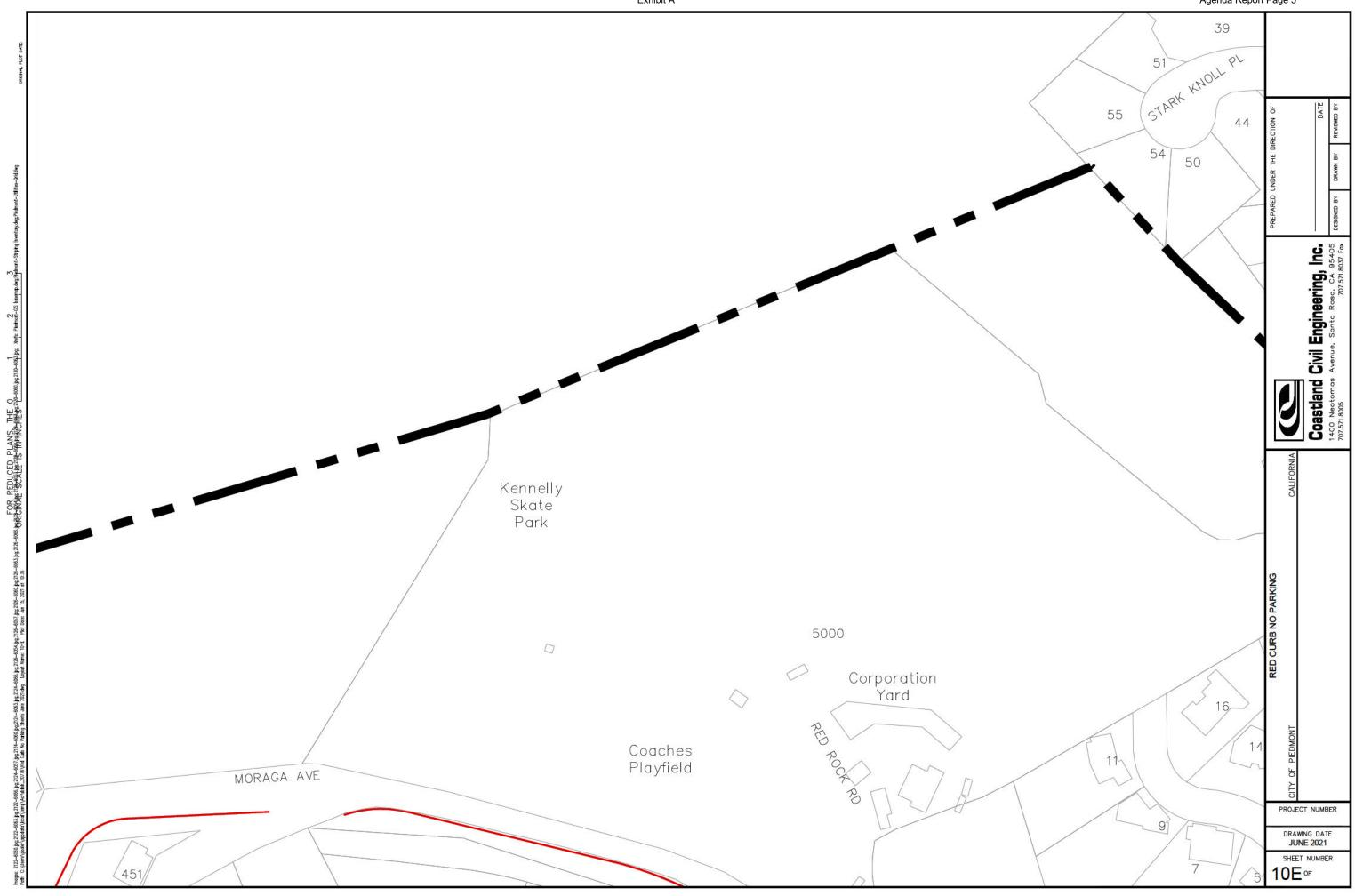
[END OF RESOLUTION]



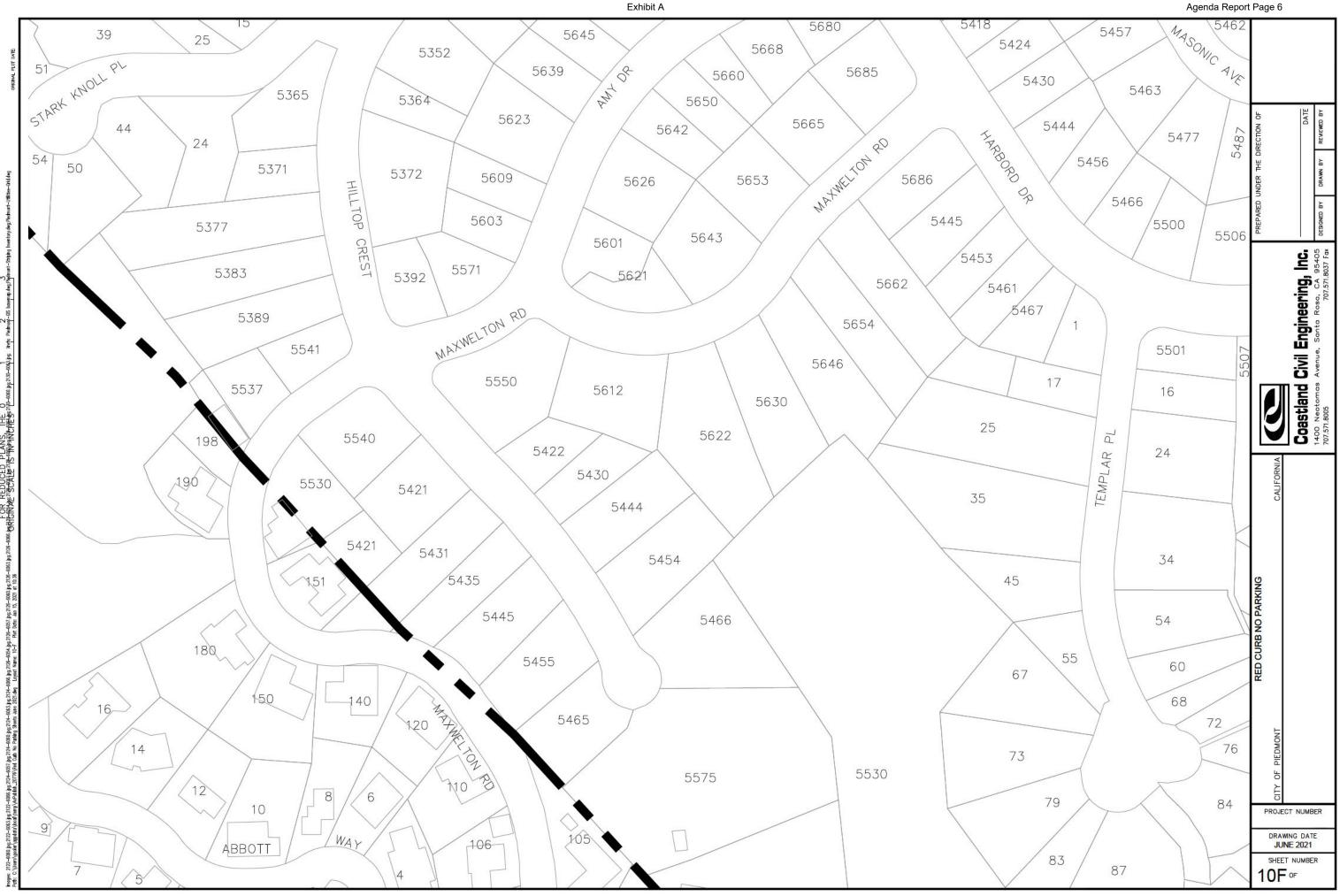






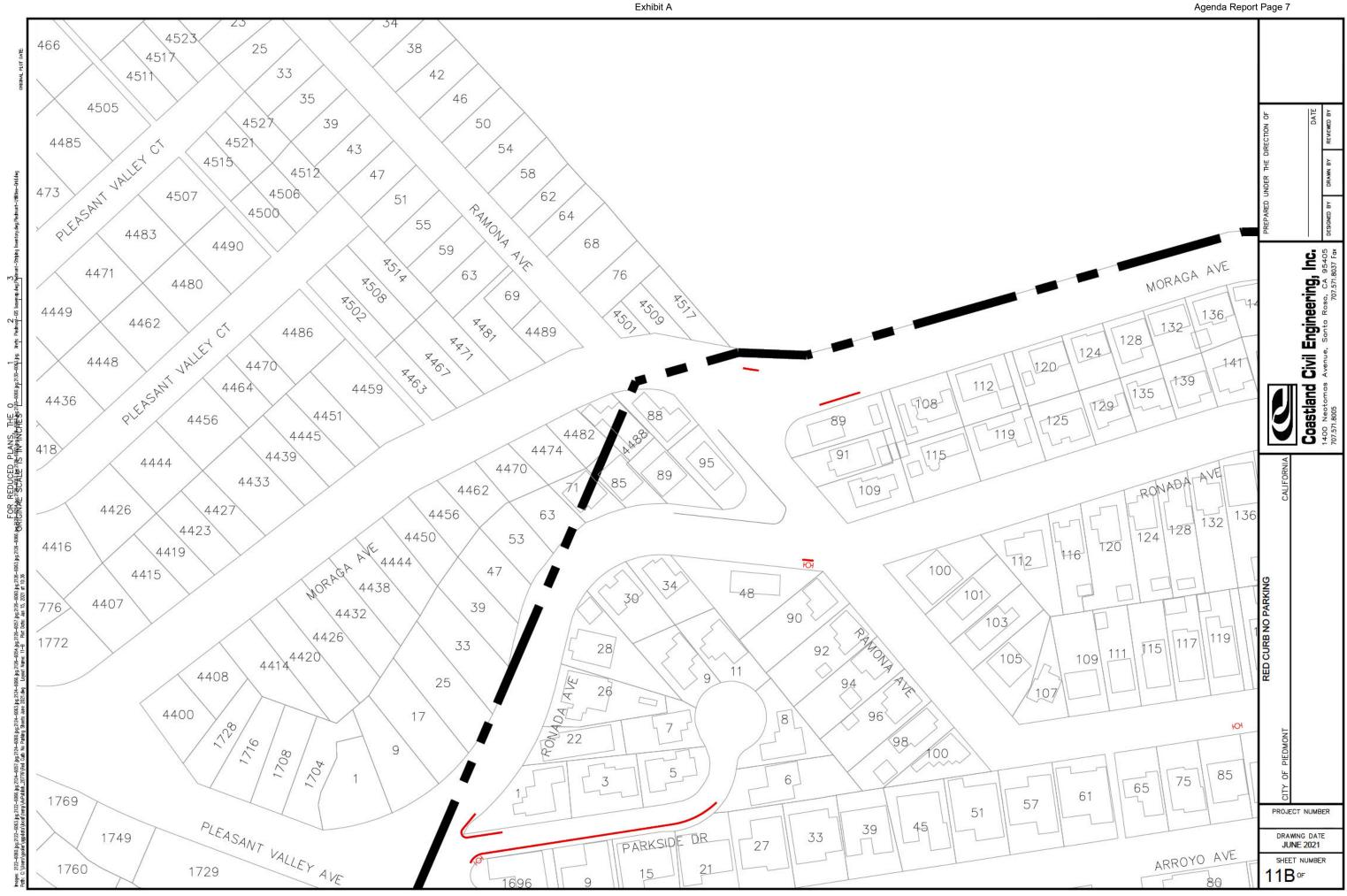


Agenda Report Page 5



Xefs: Pedmont-CIS basemap.dwg:Pipel

Agenda Report Page 6

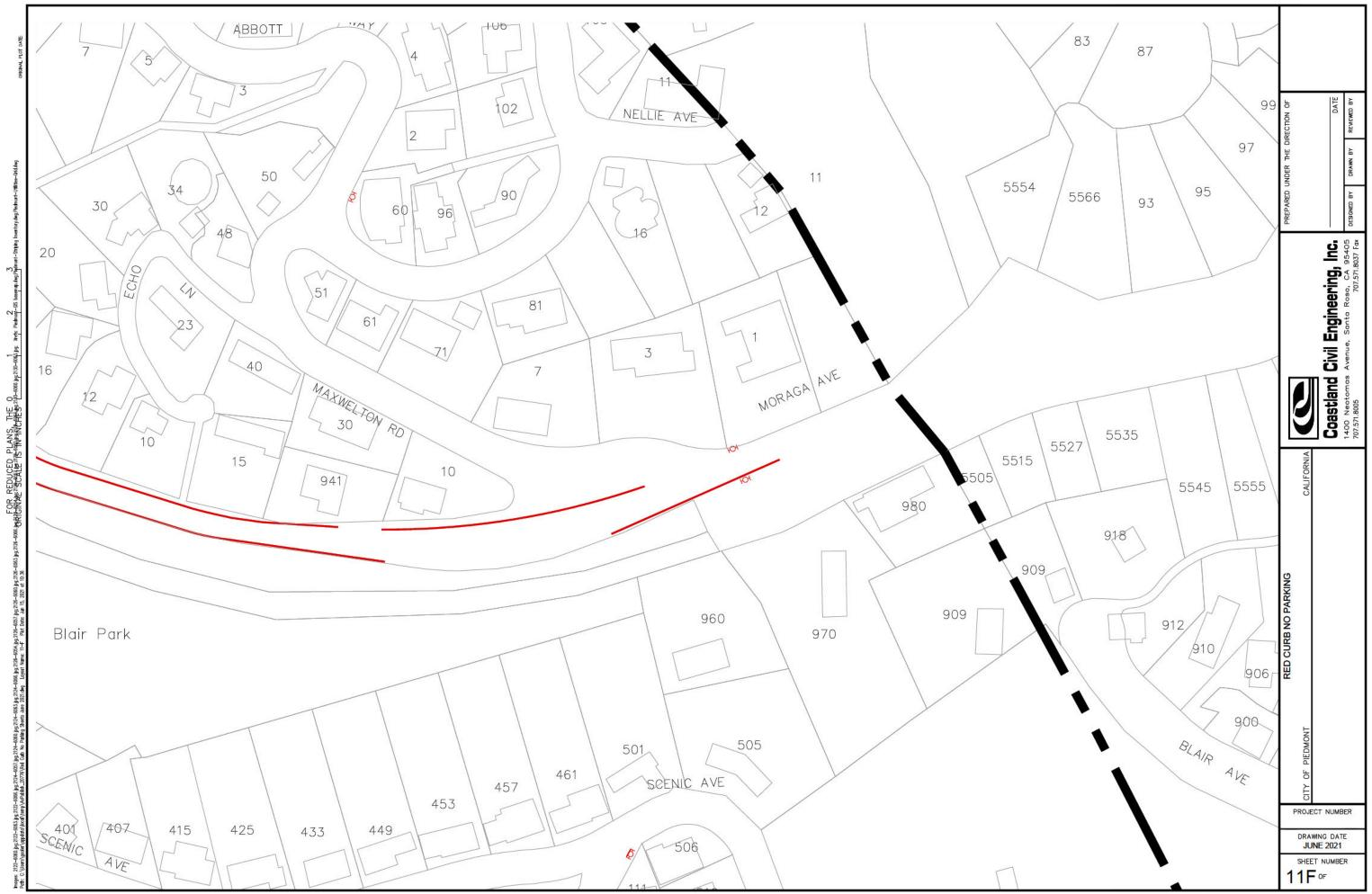




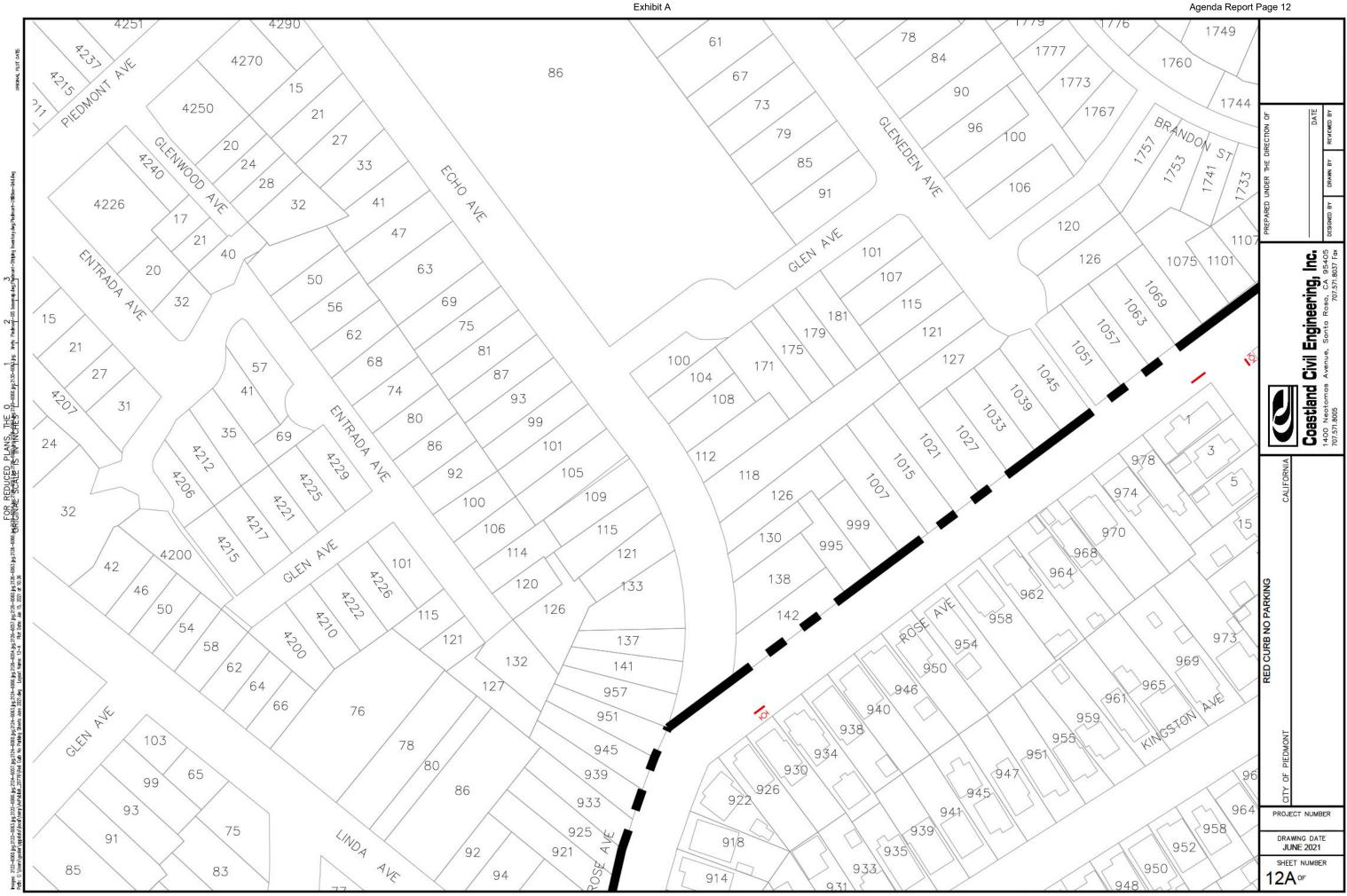
Agenda Report Page 8



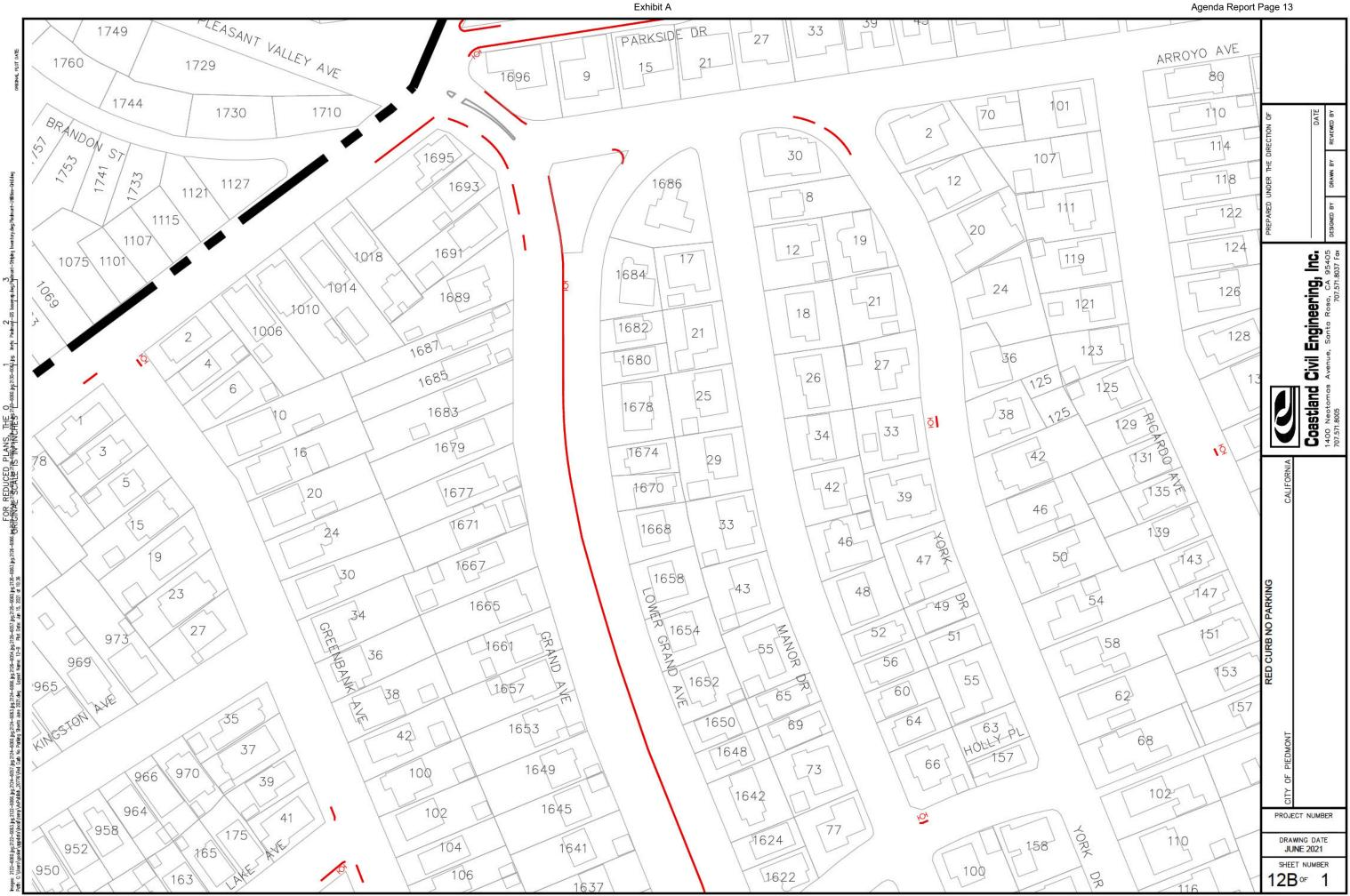




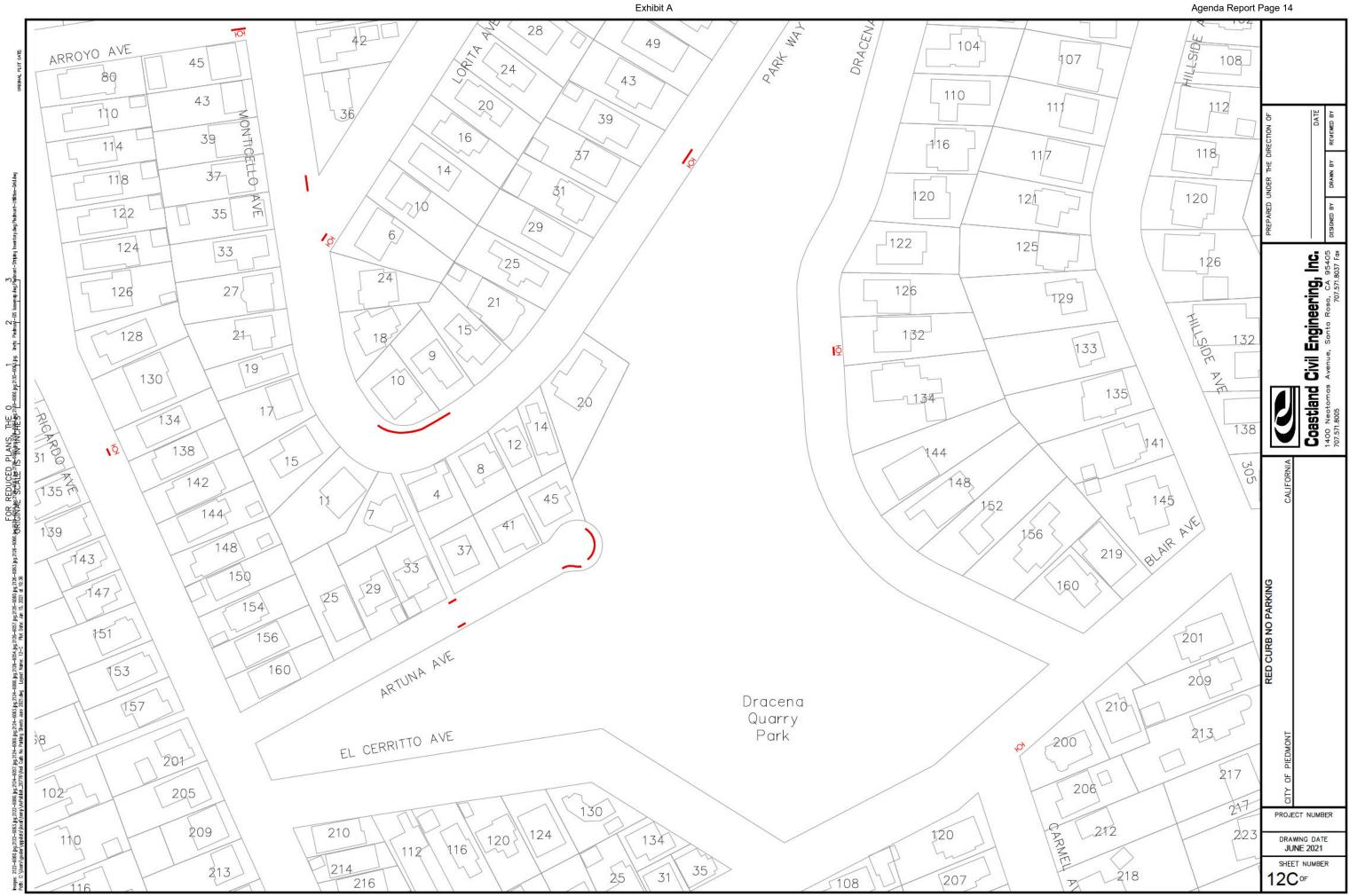
Agenda Report Page 11







Agenda Report Page 13

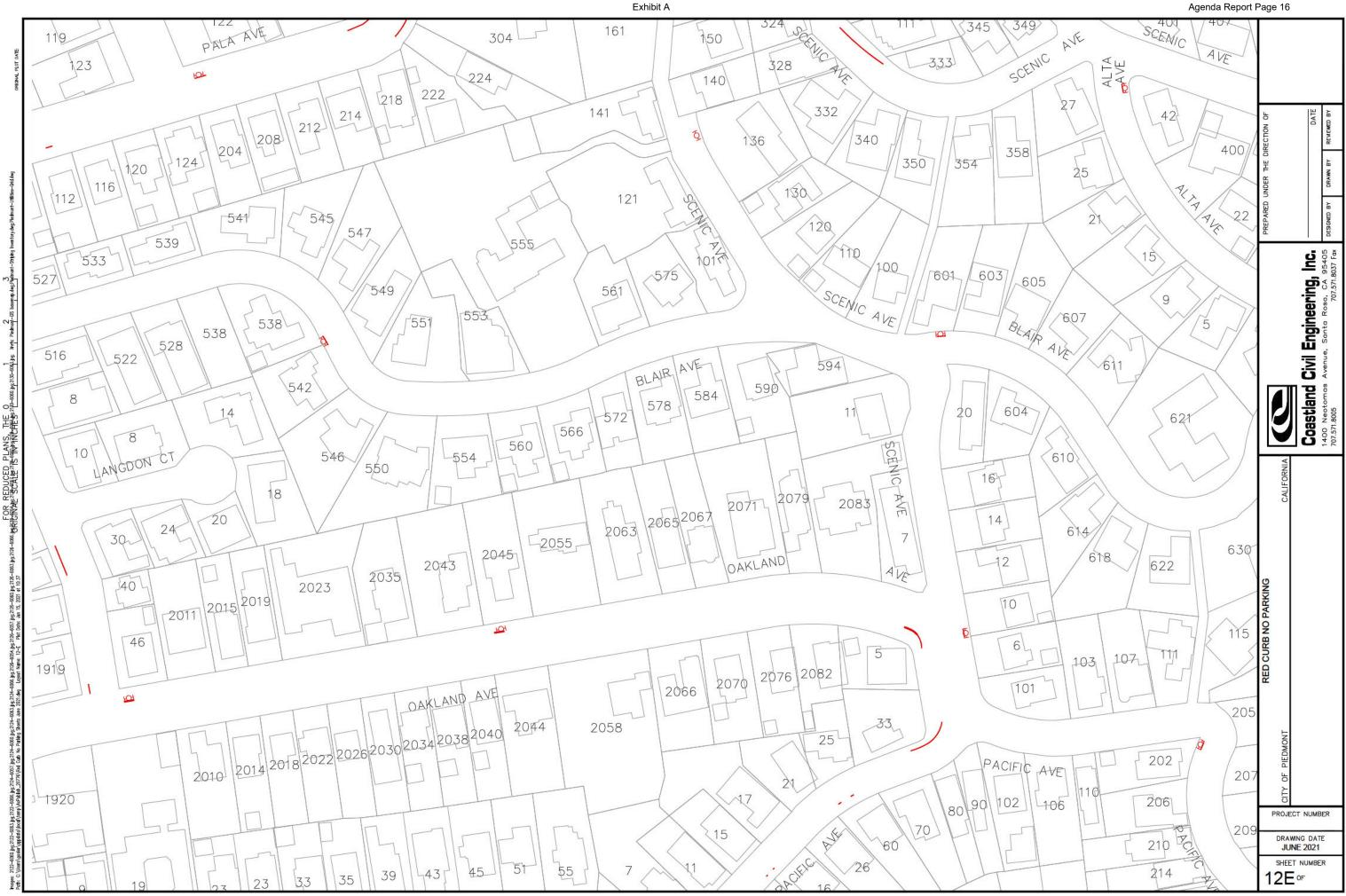


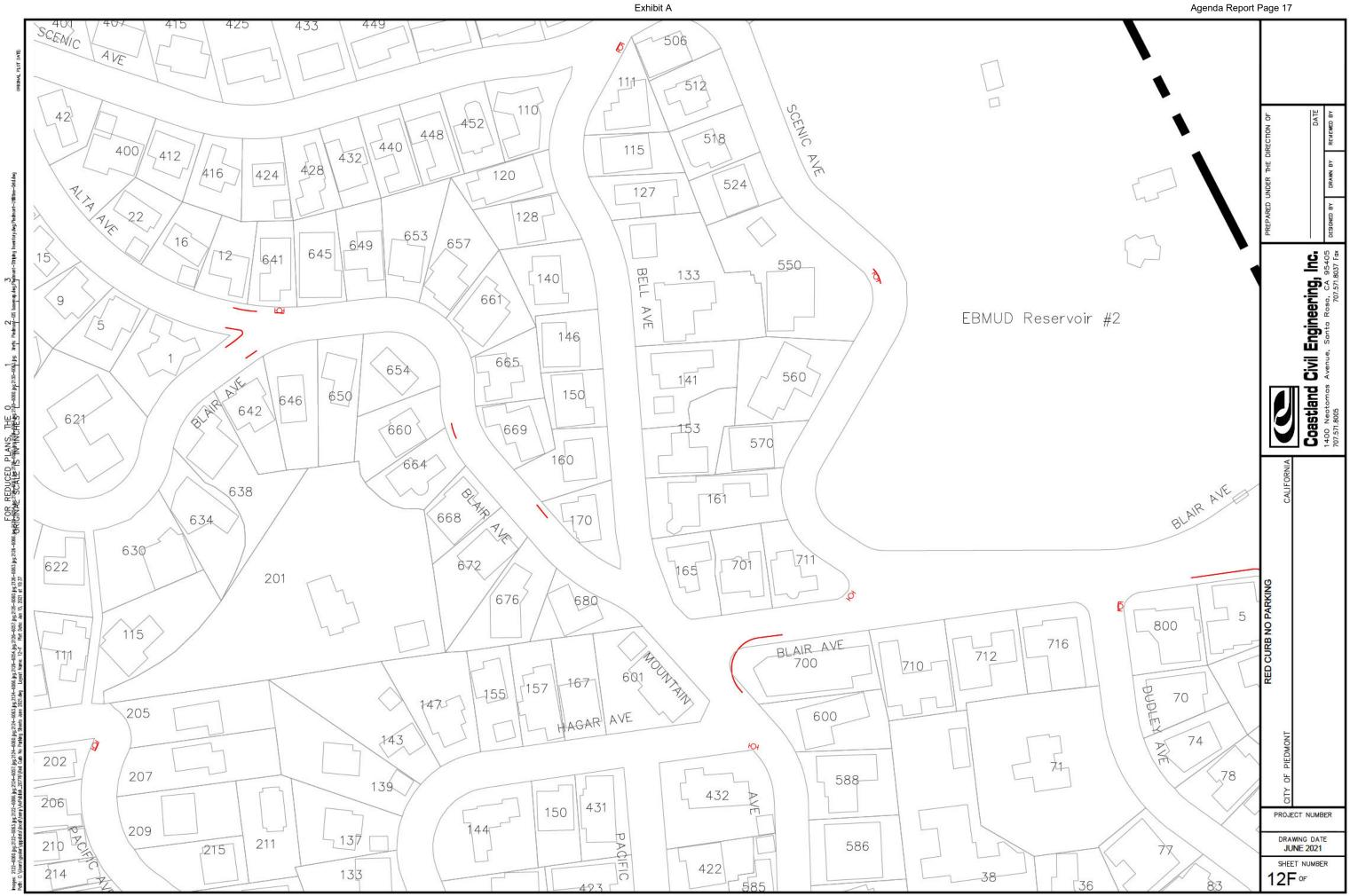
Agenda Report Page 14



3 Shedmont-GIS basemap.dwg:Phydr FOR REDUCED PLANS, THE 0 BRIGHTWRE"SCALEETIS 6HW PHYRCHESS 220-0000 195 2330-0044 195

Agenda Report Page 15

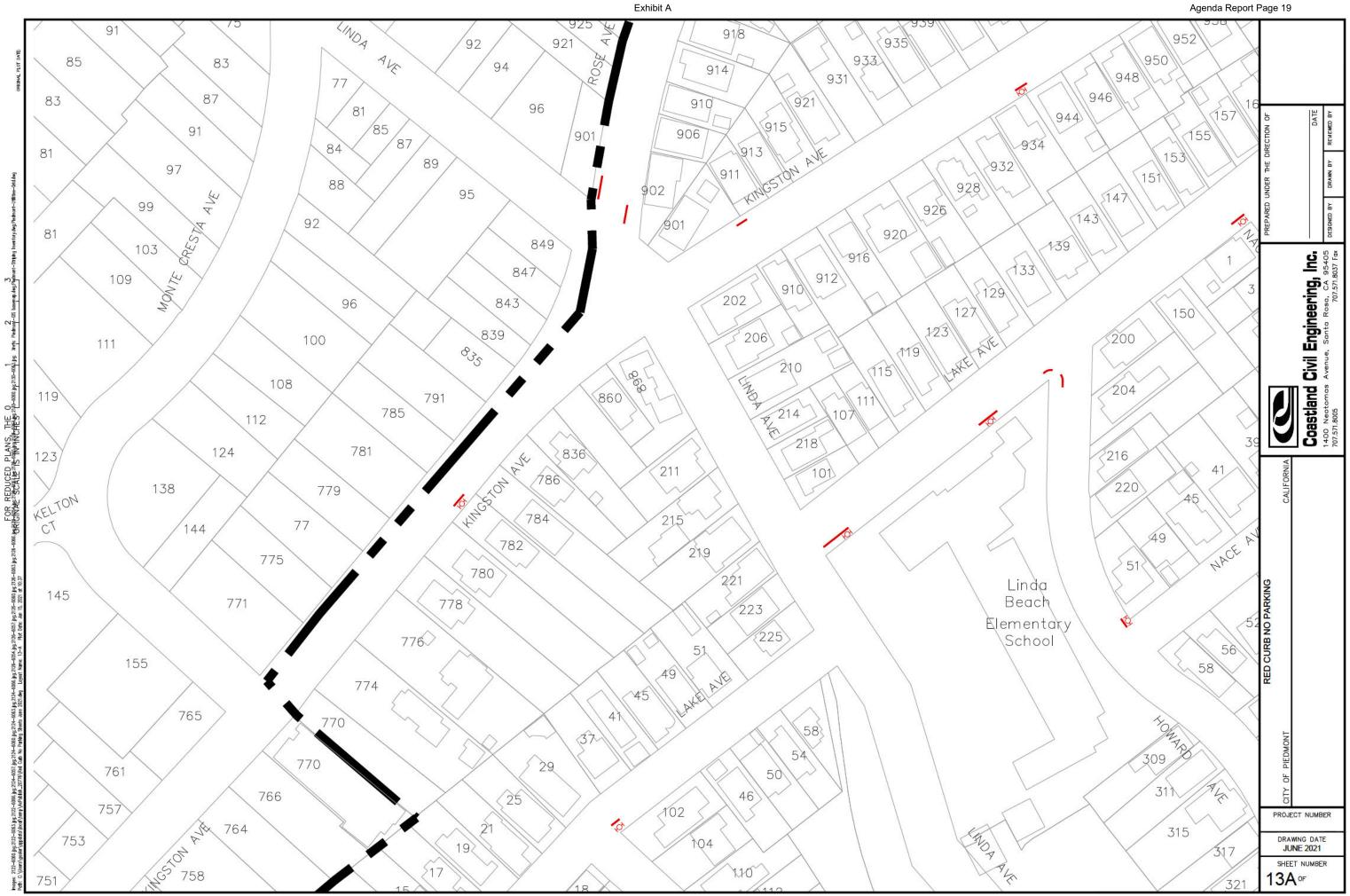




Agenda Report Page 17







Agenda Report Page 19

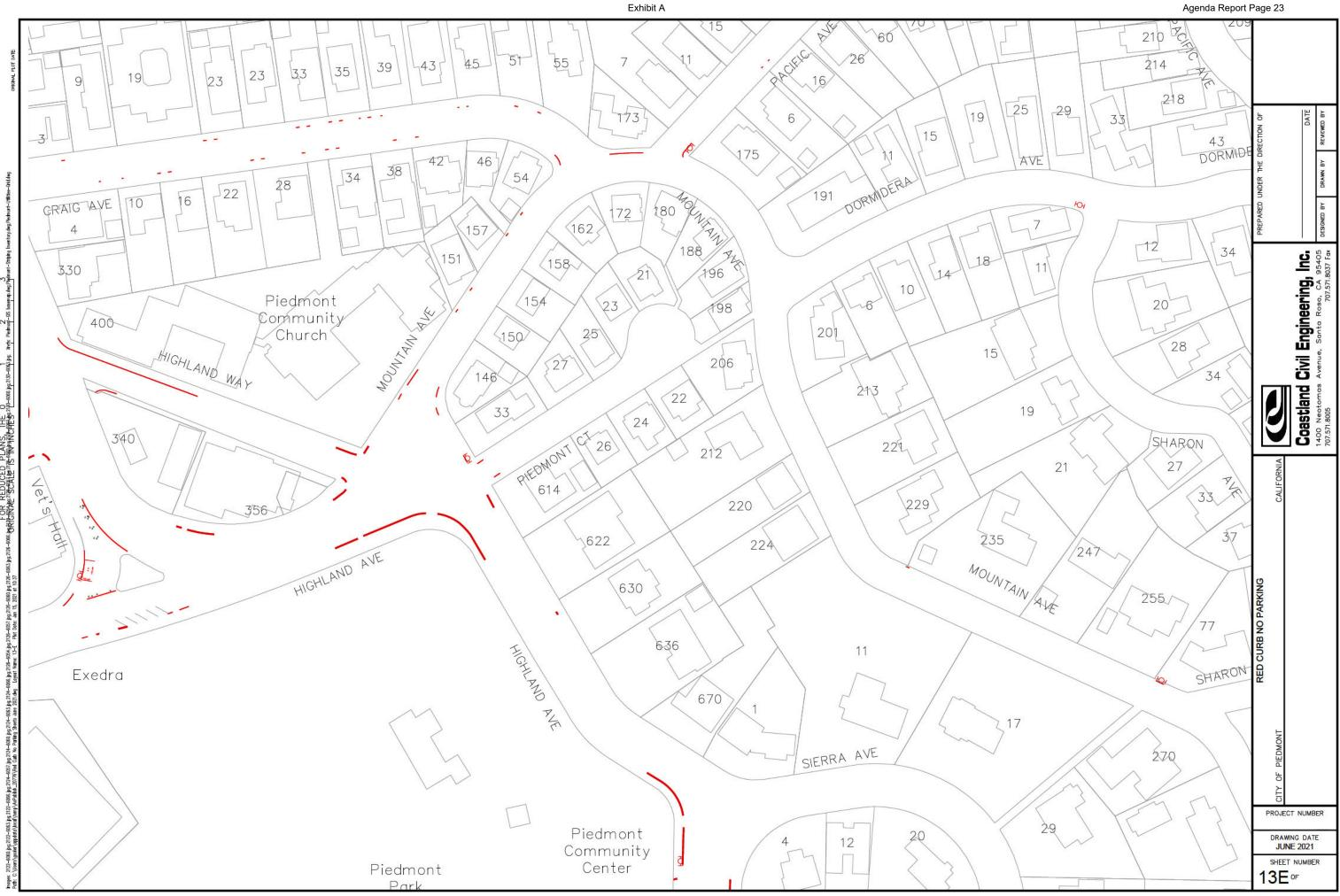


Agenda Report Page 20



Agenda Report Page 21





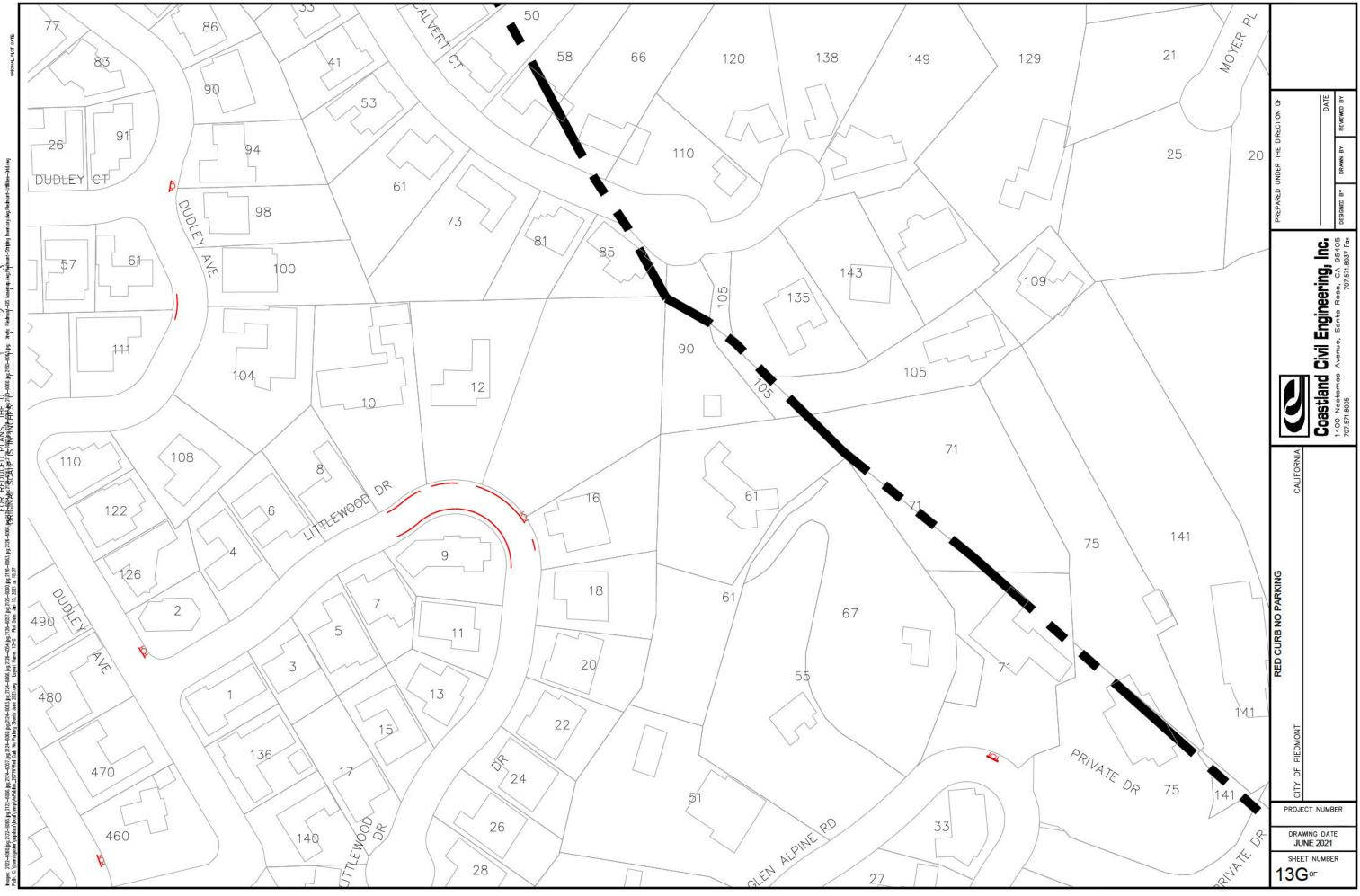
Z Xrefis: Pledmont-ClS basemap.dwg.Pletin FOR REDUCED PLANS, THE 0 BRICHNAR²¹SCRIPP17E⁶FWP9NCPFE95²¹²⁰⁻⁶⁰⁶¹29²¹²⁰⁻⁶⁰⁴¹29

Agenda Report Page 23



Wefs: Piedmont-CIS b FOR REDUCED PLANS, THE 0 BRICHWAR 27 SCALE 21 Schwag NC FRESS 22 No. 29 21 30 - 014 195

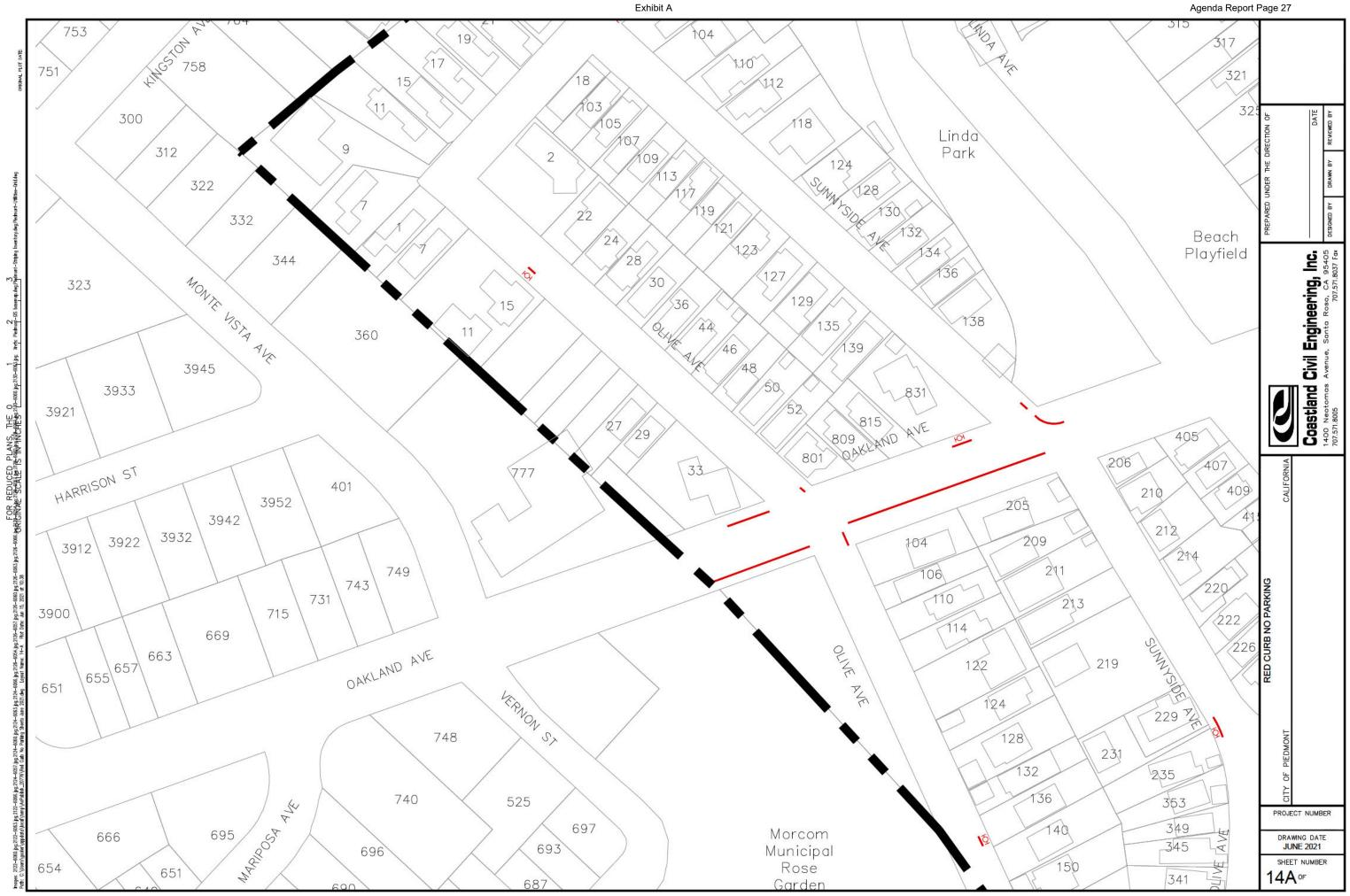
Agenda Report Page 24



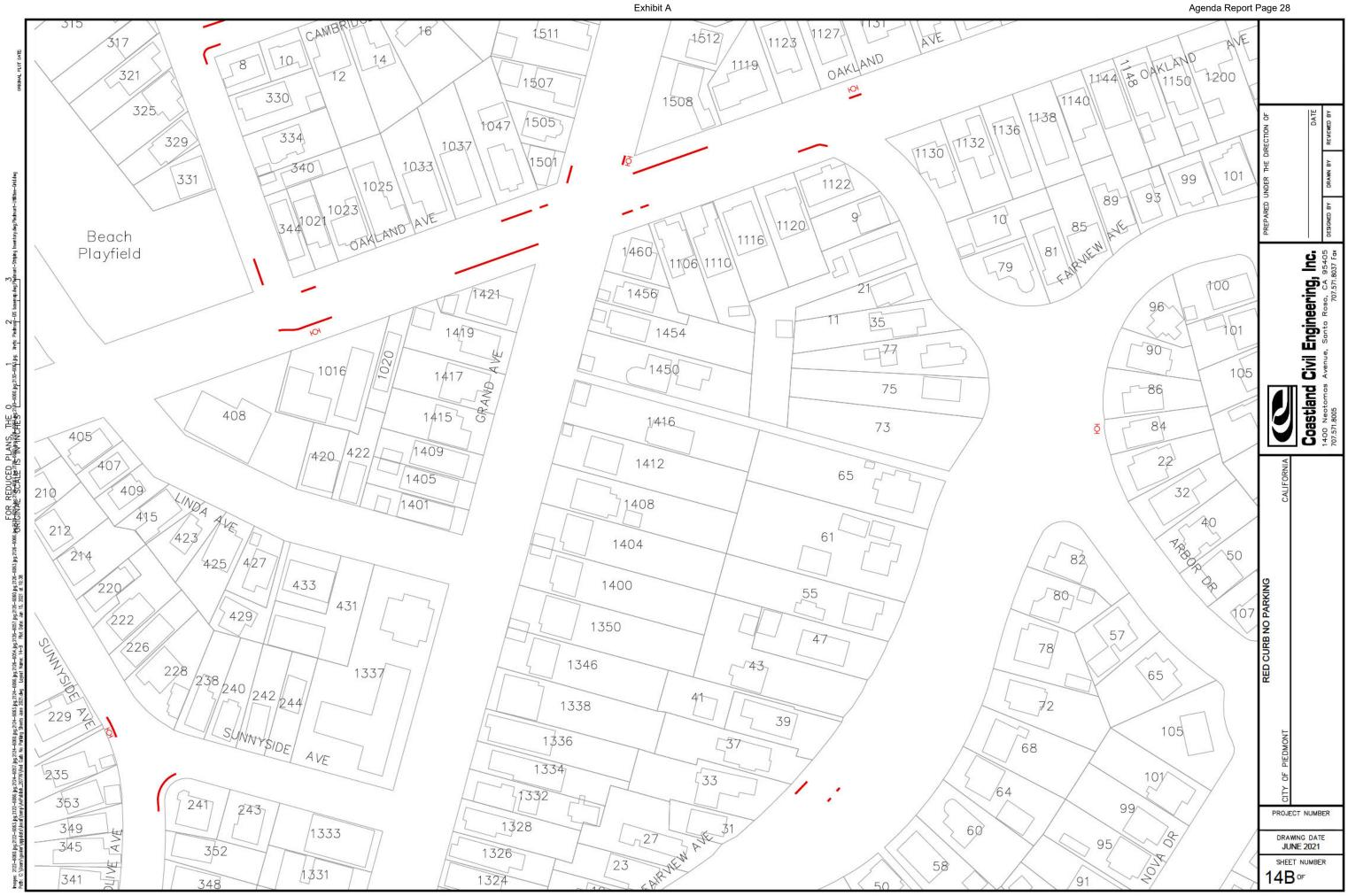
3 Wets: Pladmont-CIS basemap.dog.Phelmar

Agenda Report Page 25

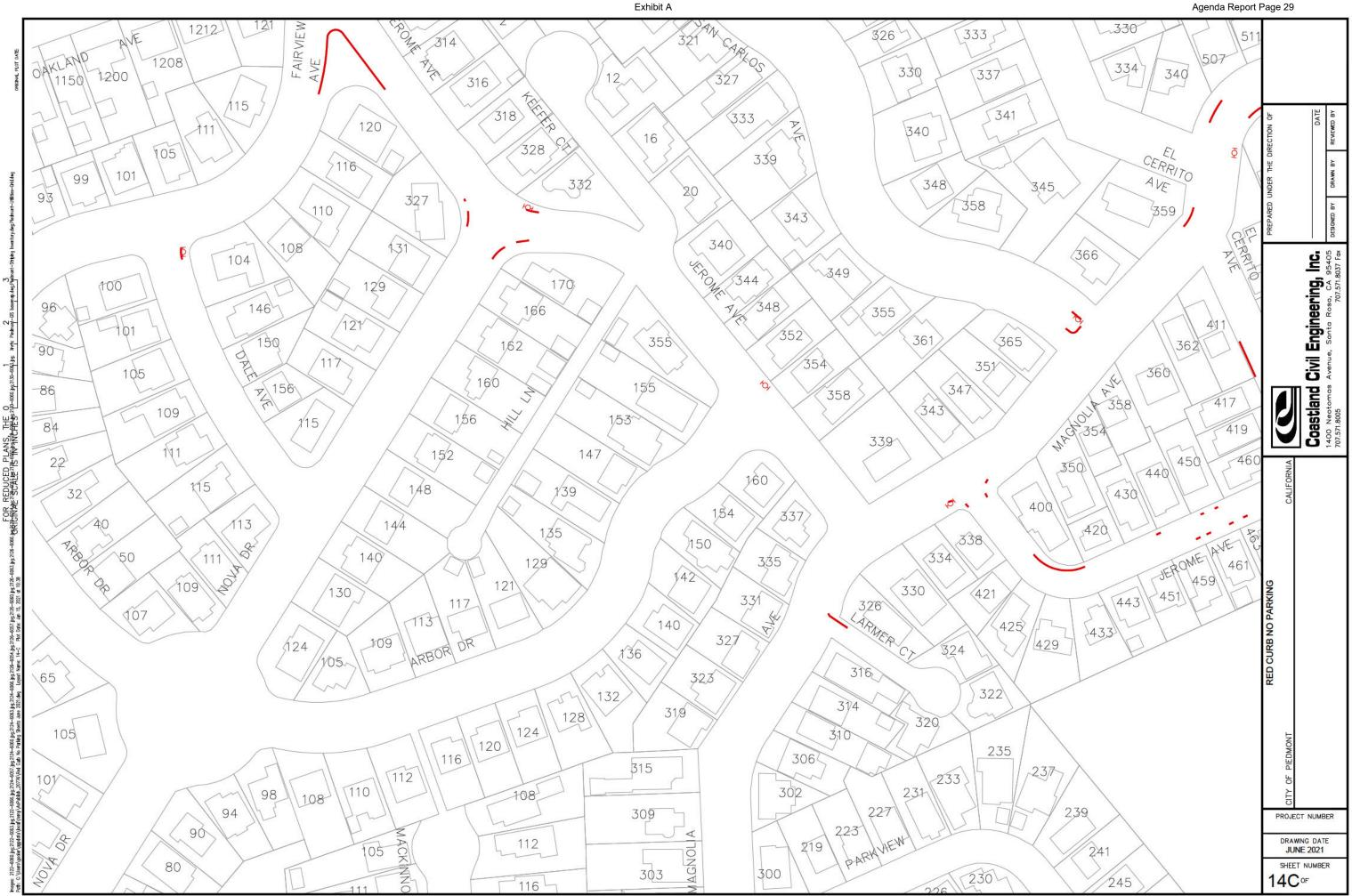


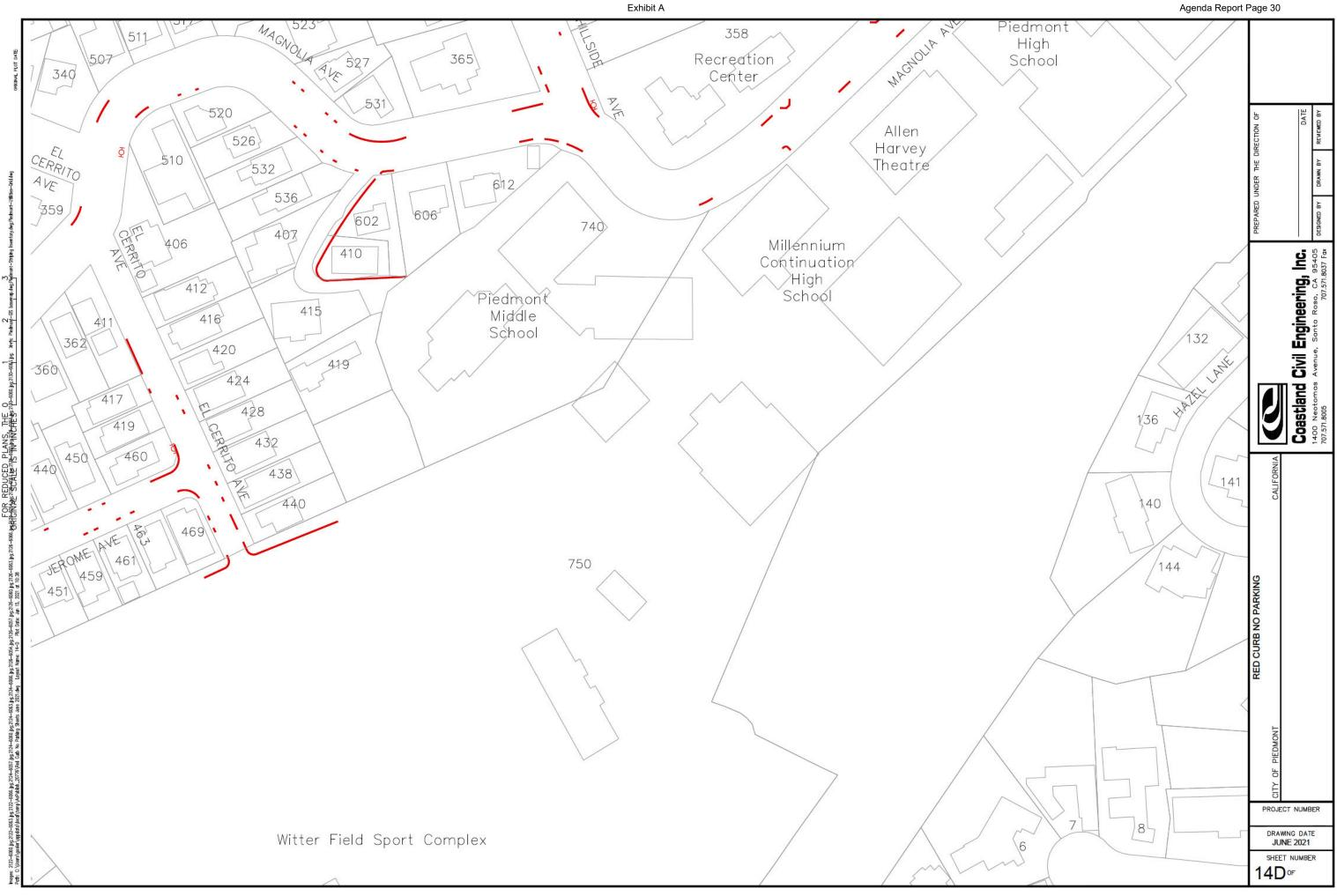


Agenda Report Page 27



Agenda Report Page 28

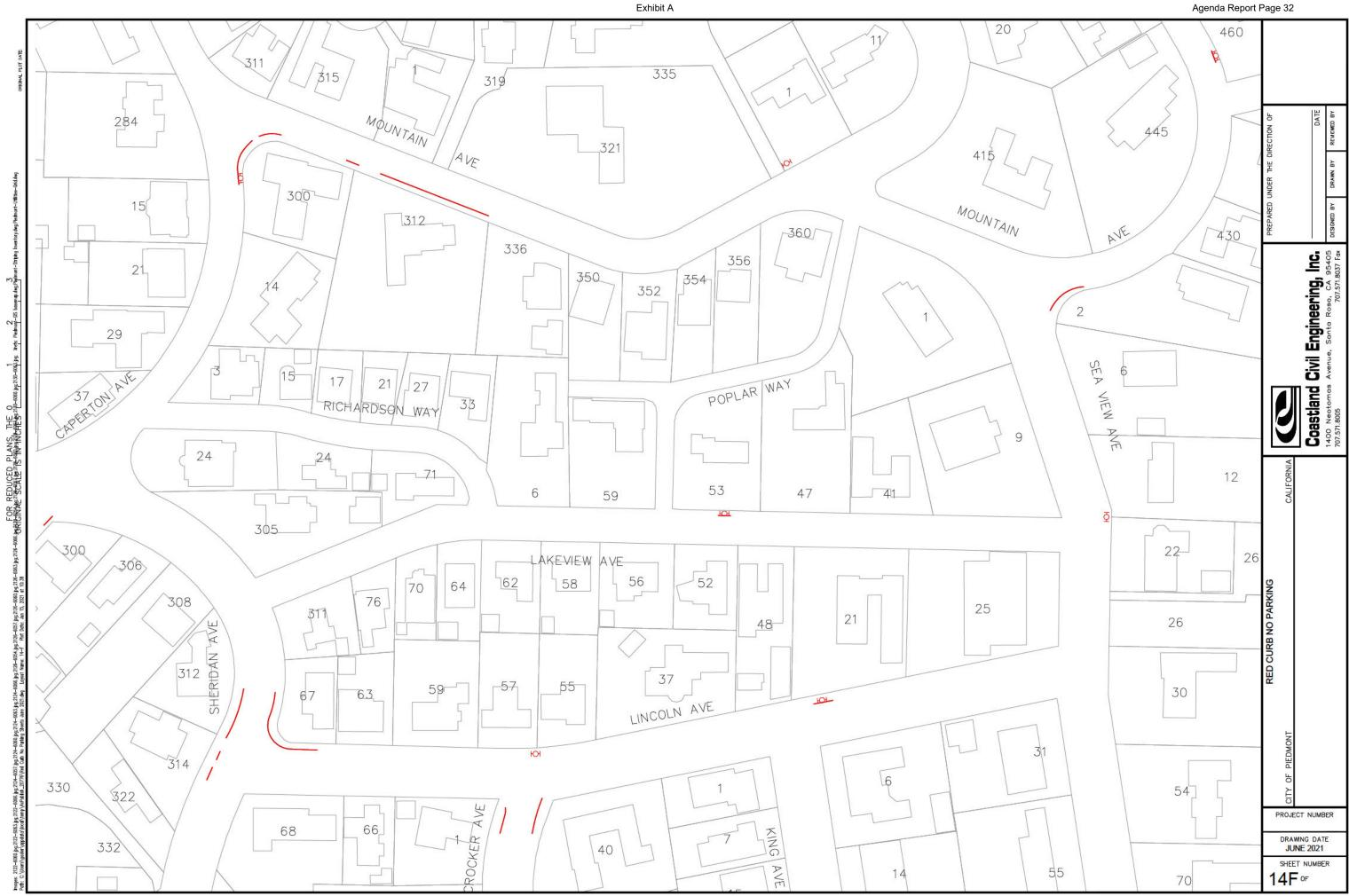


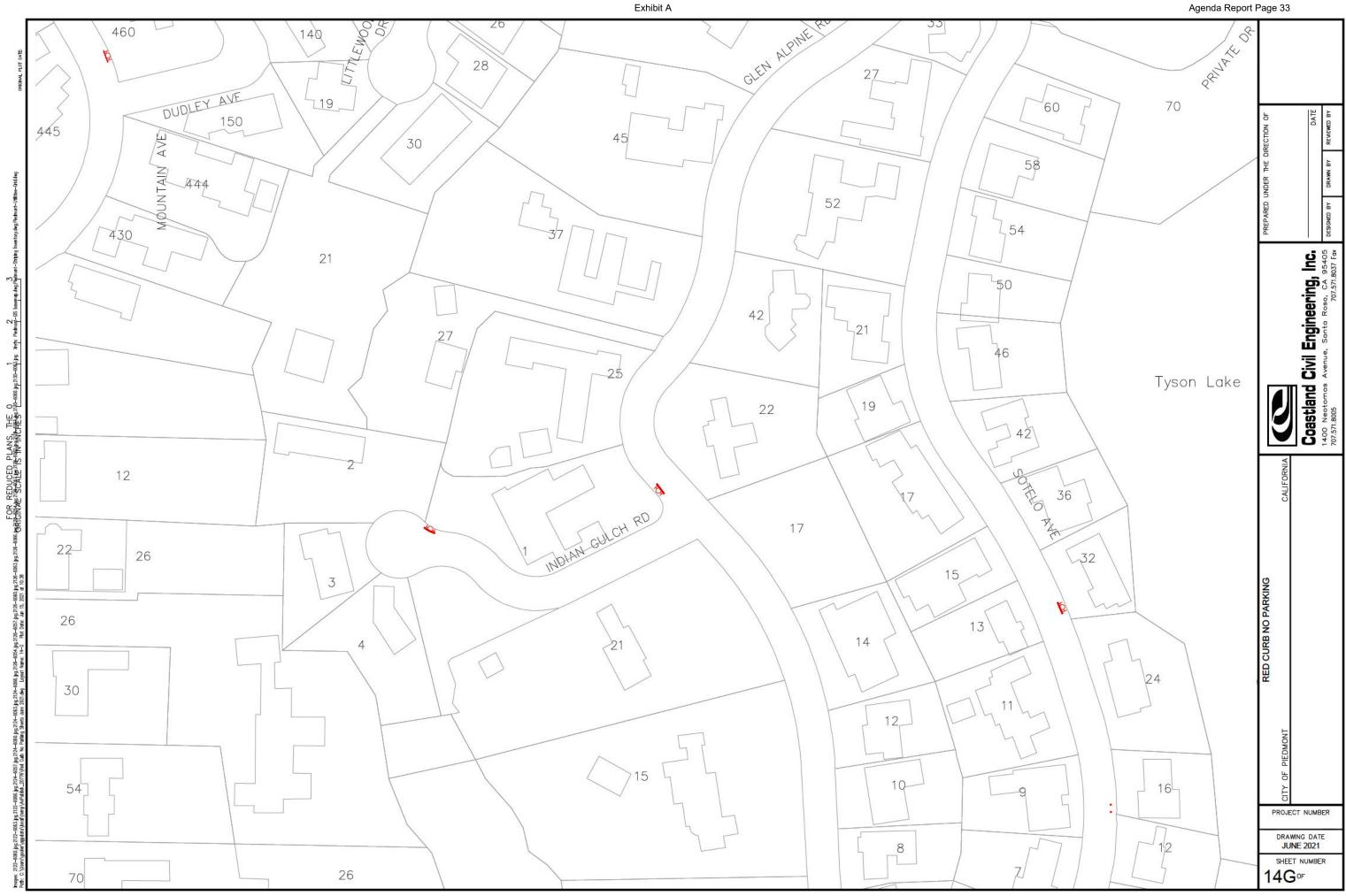


Wefs: Piedmont-CIS b FOR REDUCED PLANS, THE 0 BRIGHNAME "SCHALME" REPAIR OF 12 - 00 - 1

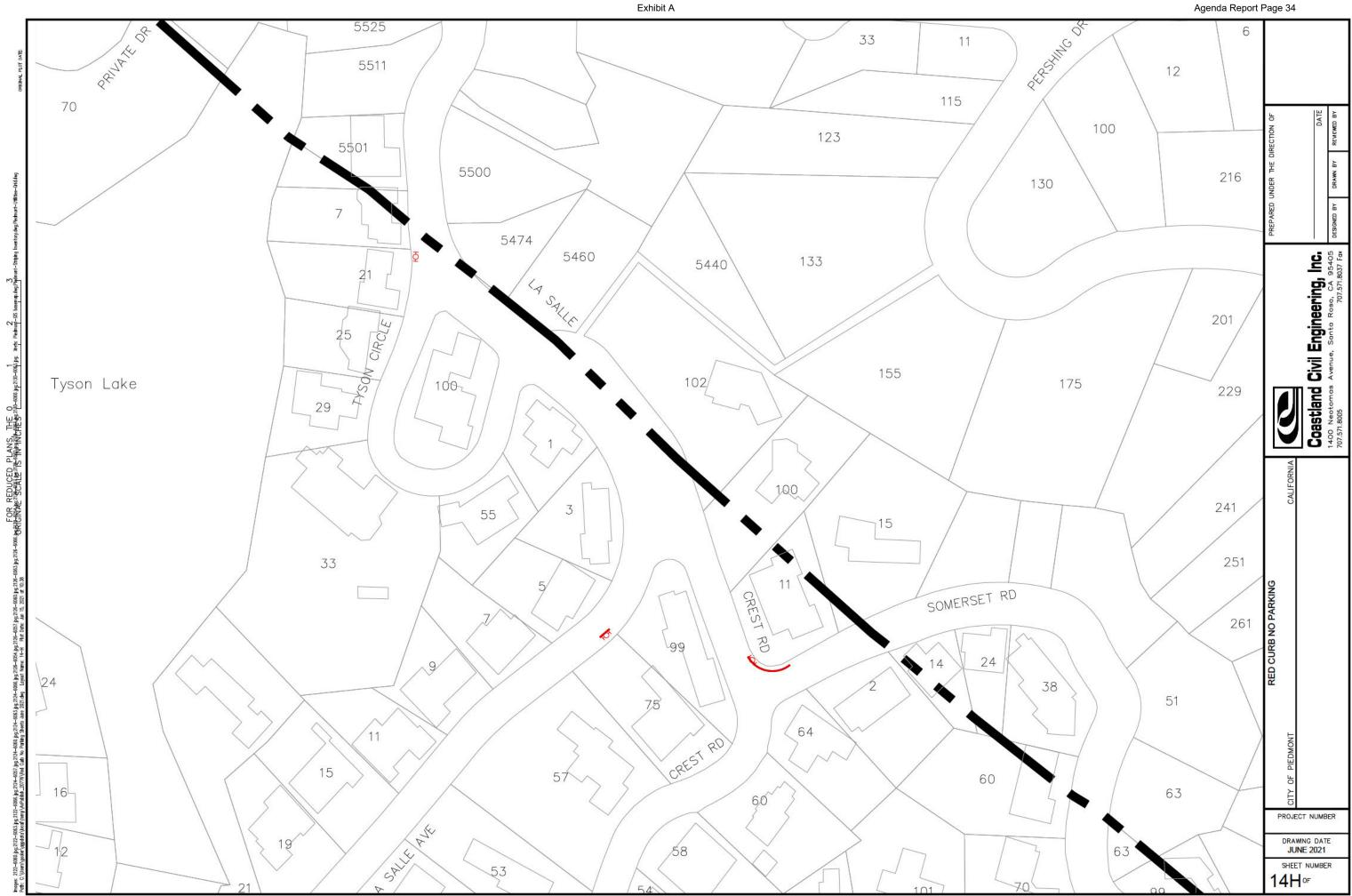
Agenda Report Page 30











Agenda Report Page 34



Agenda Report Page 35

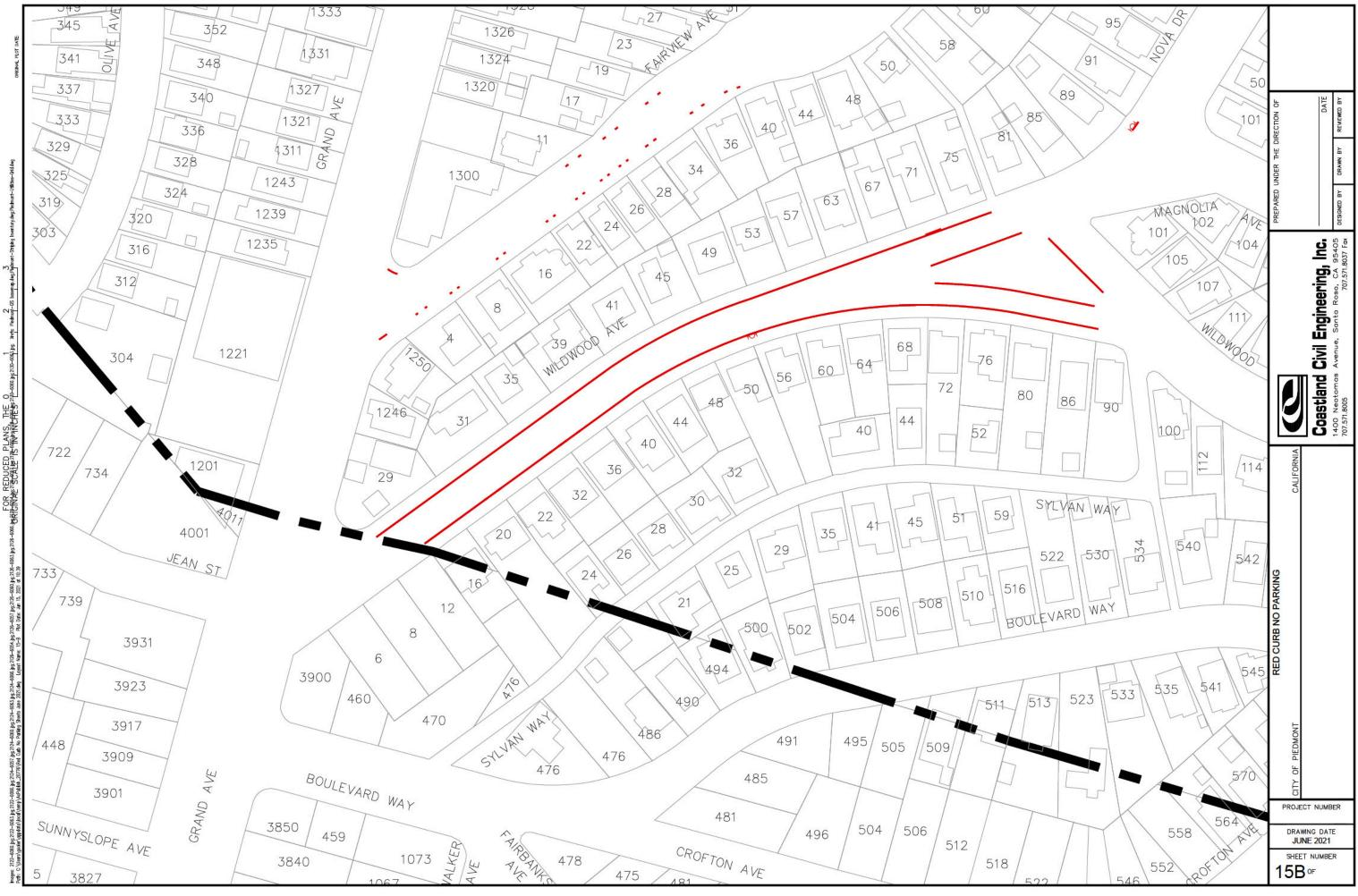
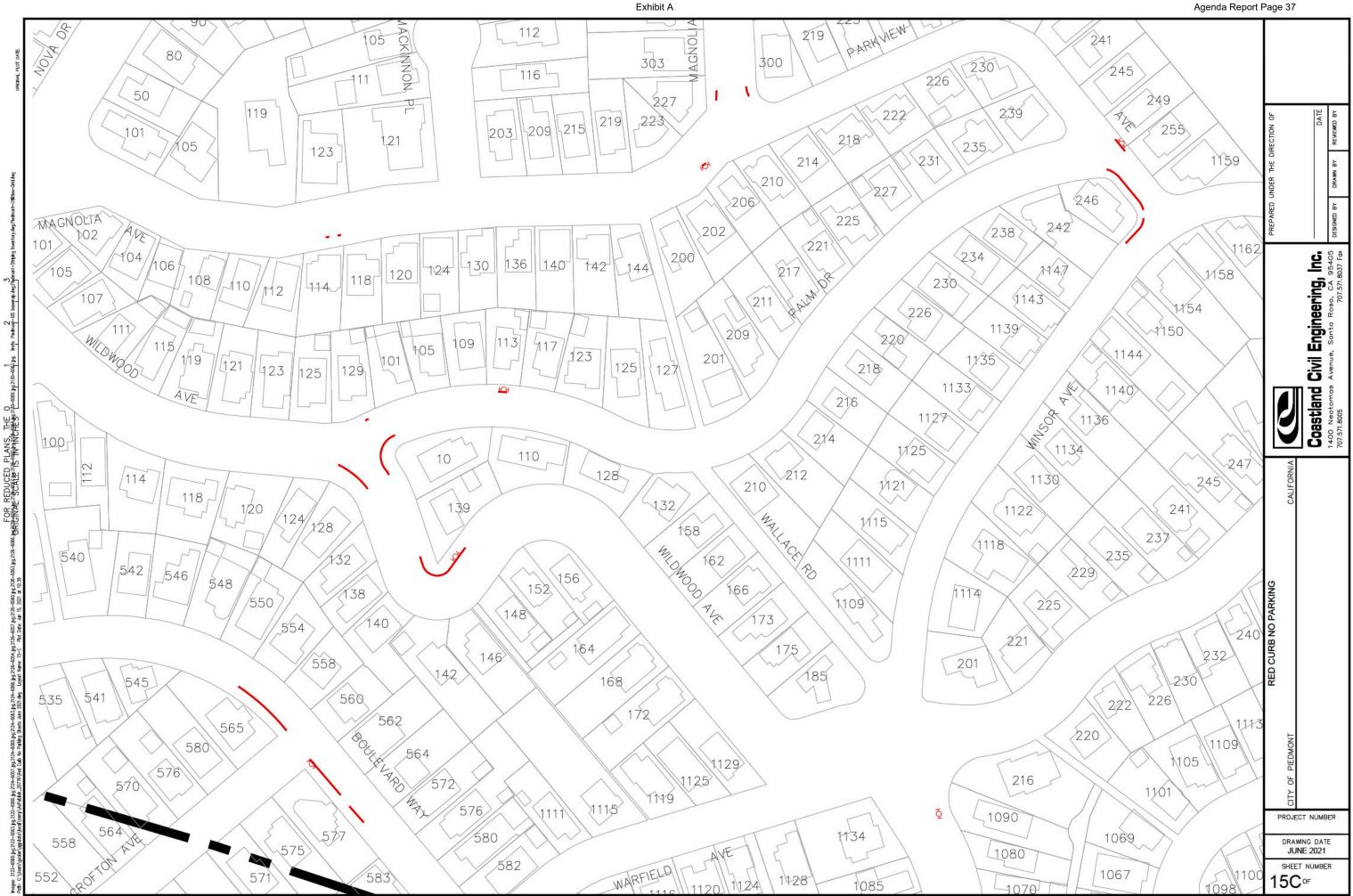
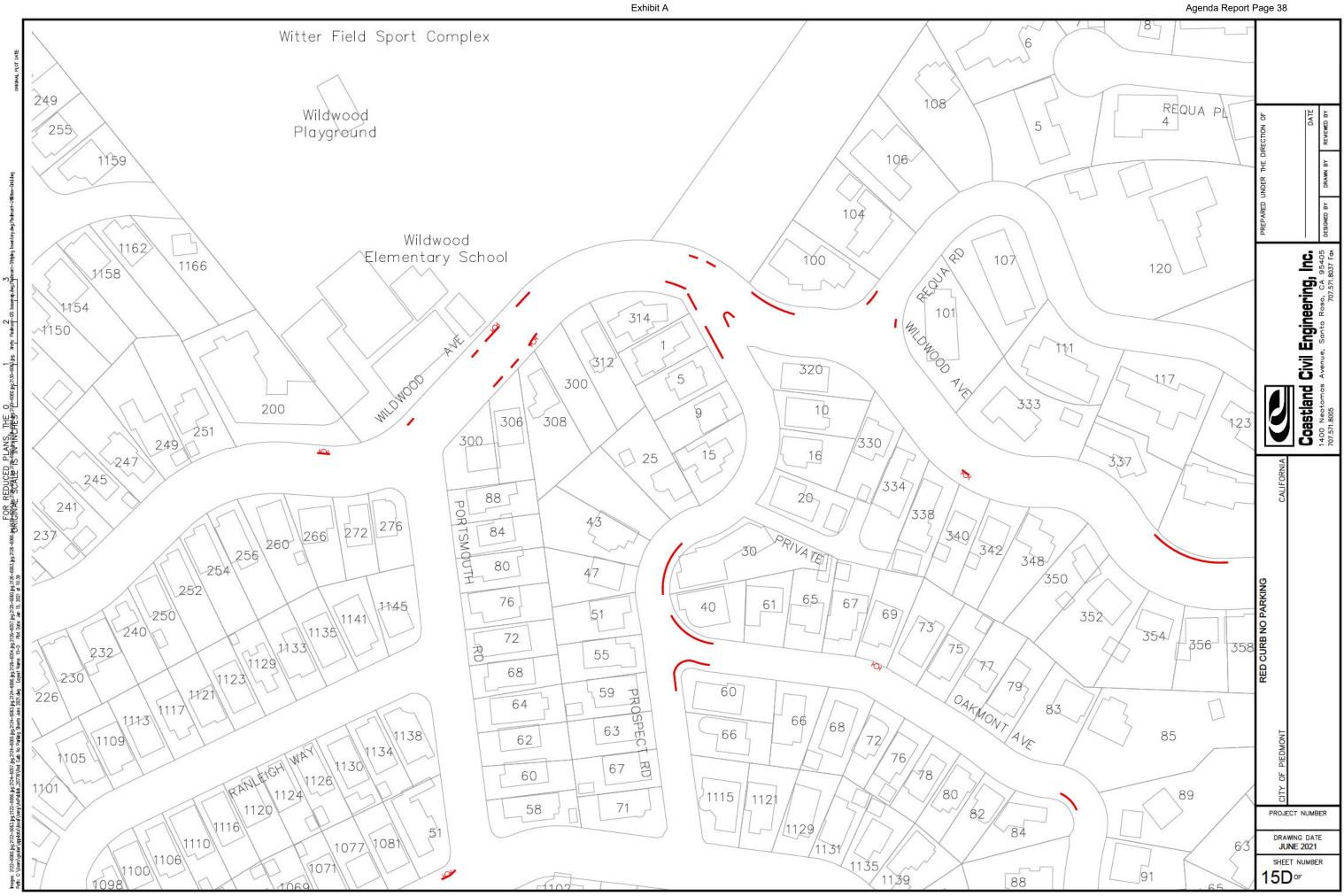


Exhibit A



Agenda Report Page 37



Agenda Report Page 38



Agenda Report Page 39



3 and Performance Wefs: Piedmont-CIS b FOR REDUCED PLANS, THE 0 BRICHINARE "SCALERE "ITS-BIRD PROFILE SERVICE OF 1914

Agenda Report Page 40

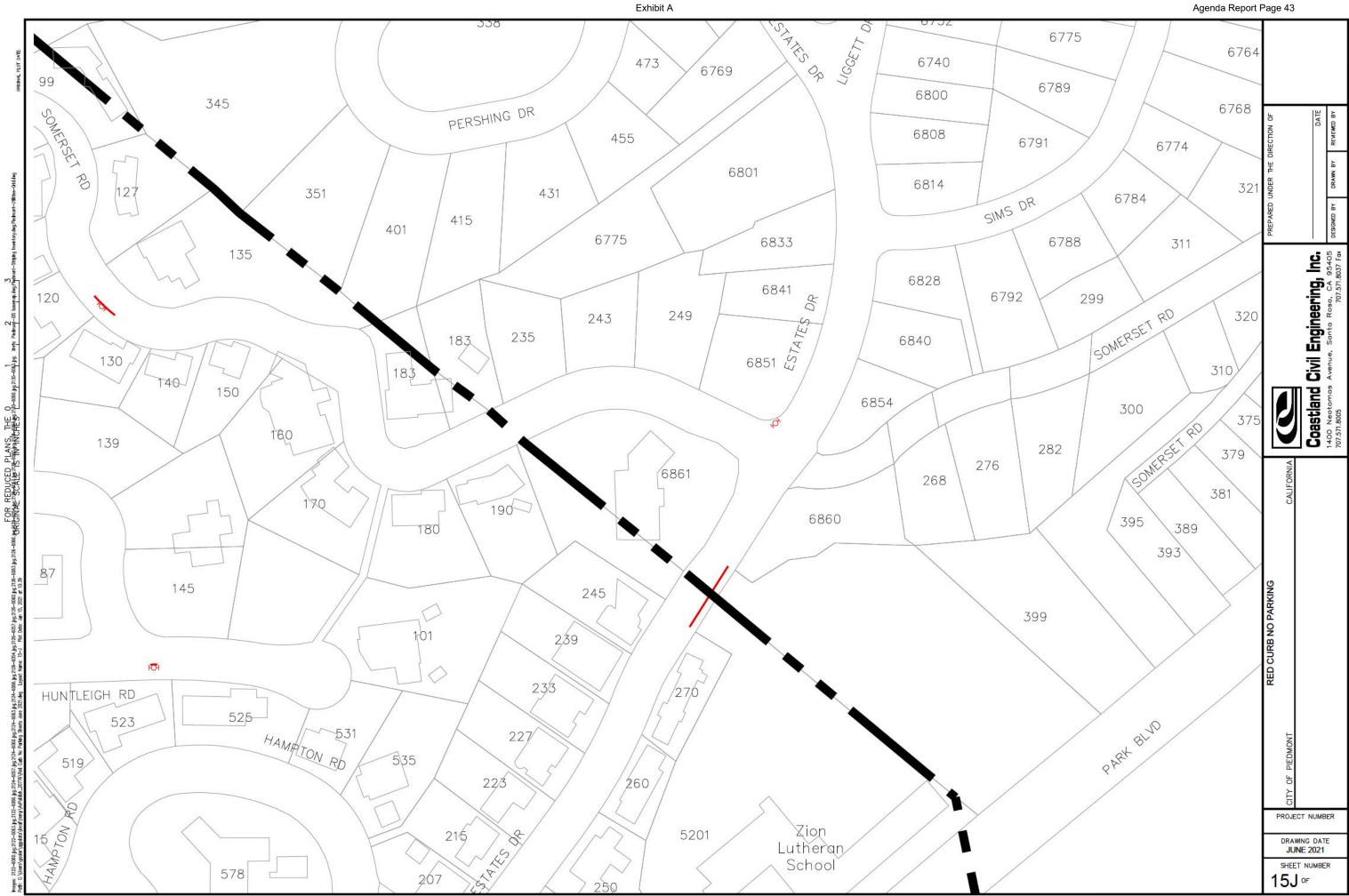


Agenda Report Page 41

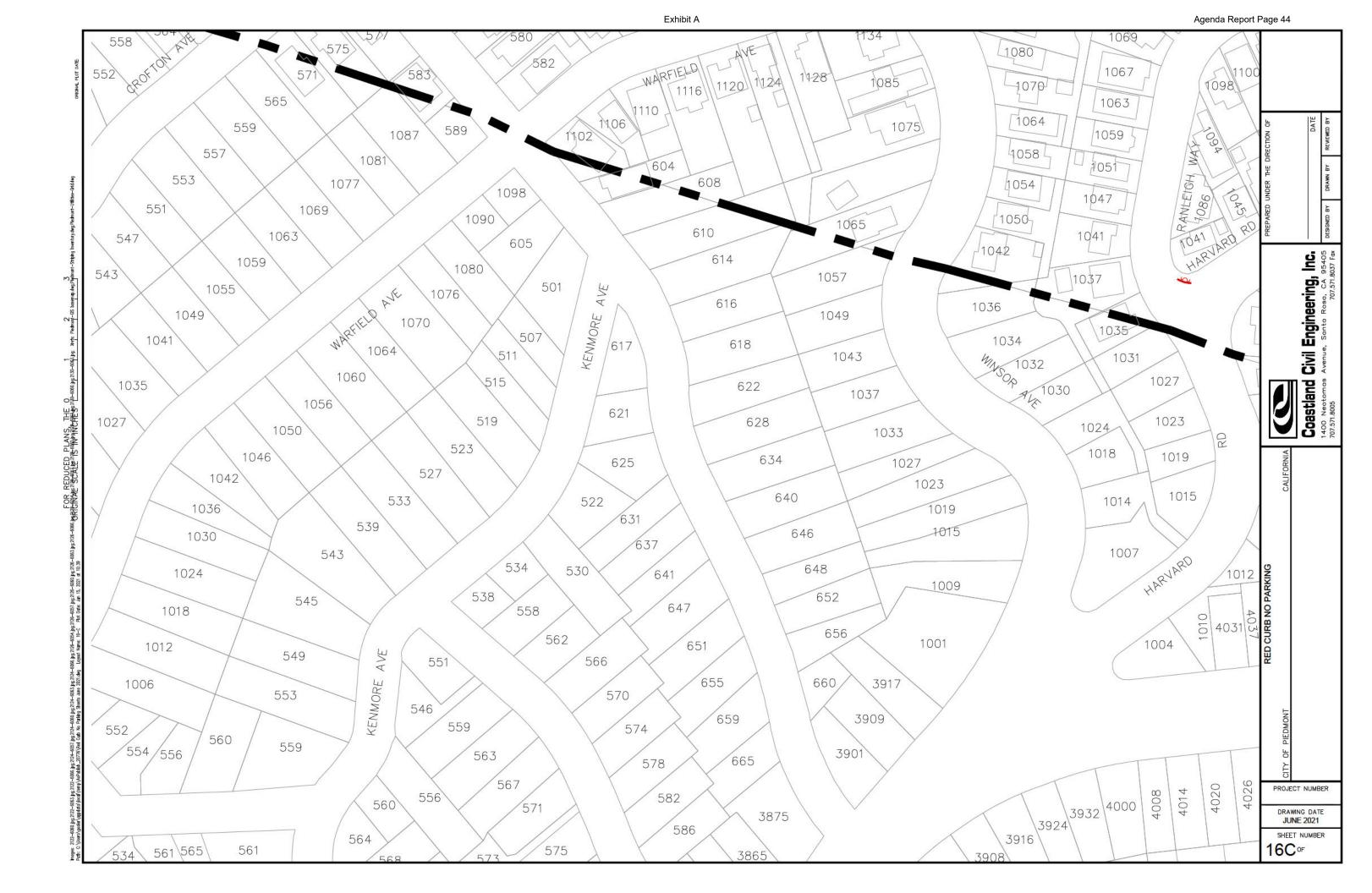


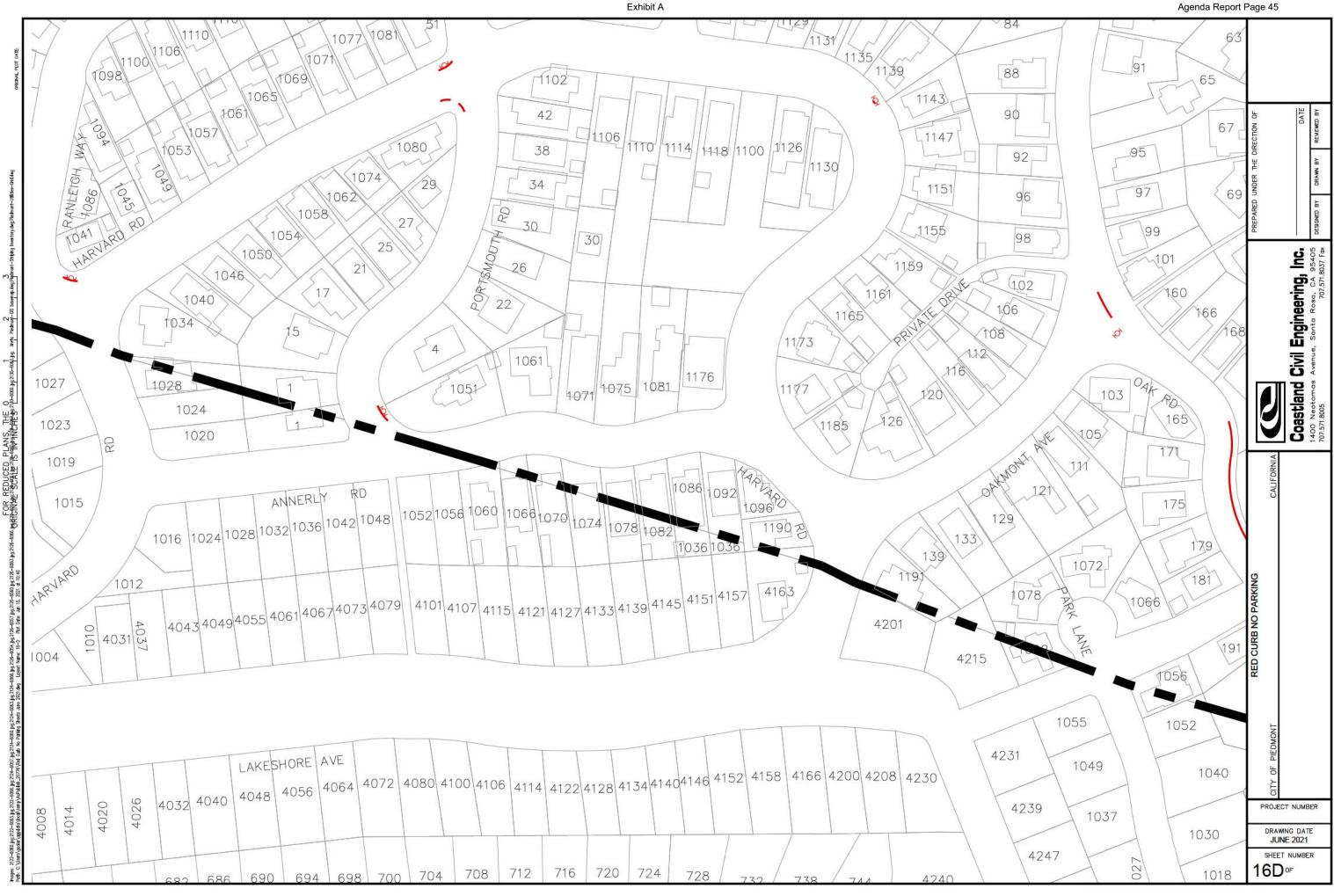
Exhibit A

Agenda Report Page 42

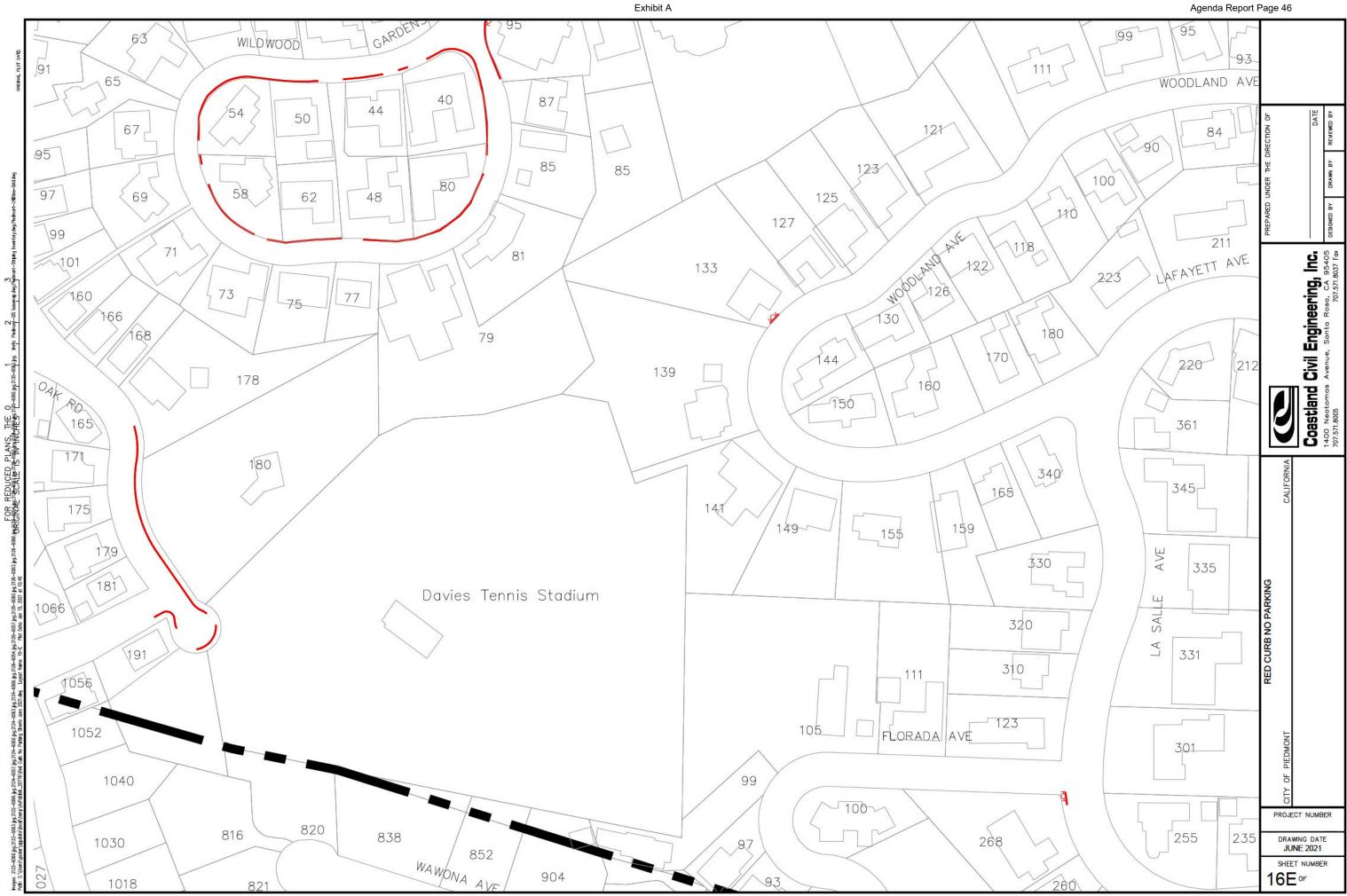


Agenda Report Page 43





Agenda Report Page 45



Agenda Report Page 46

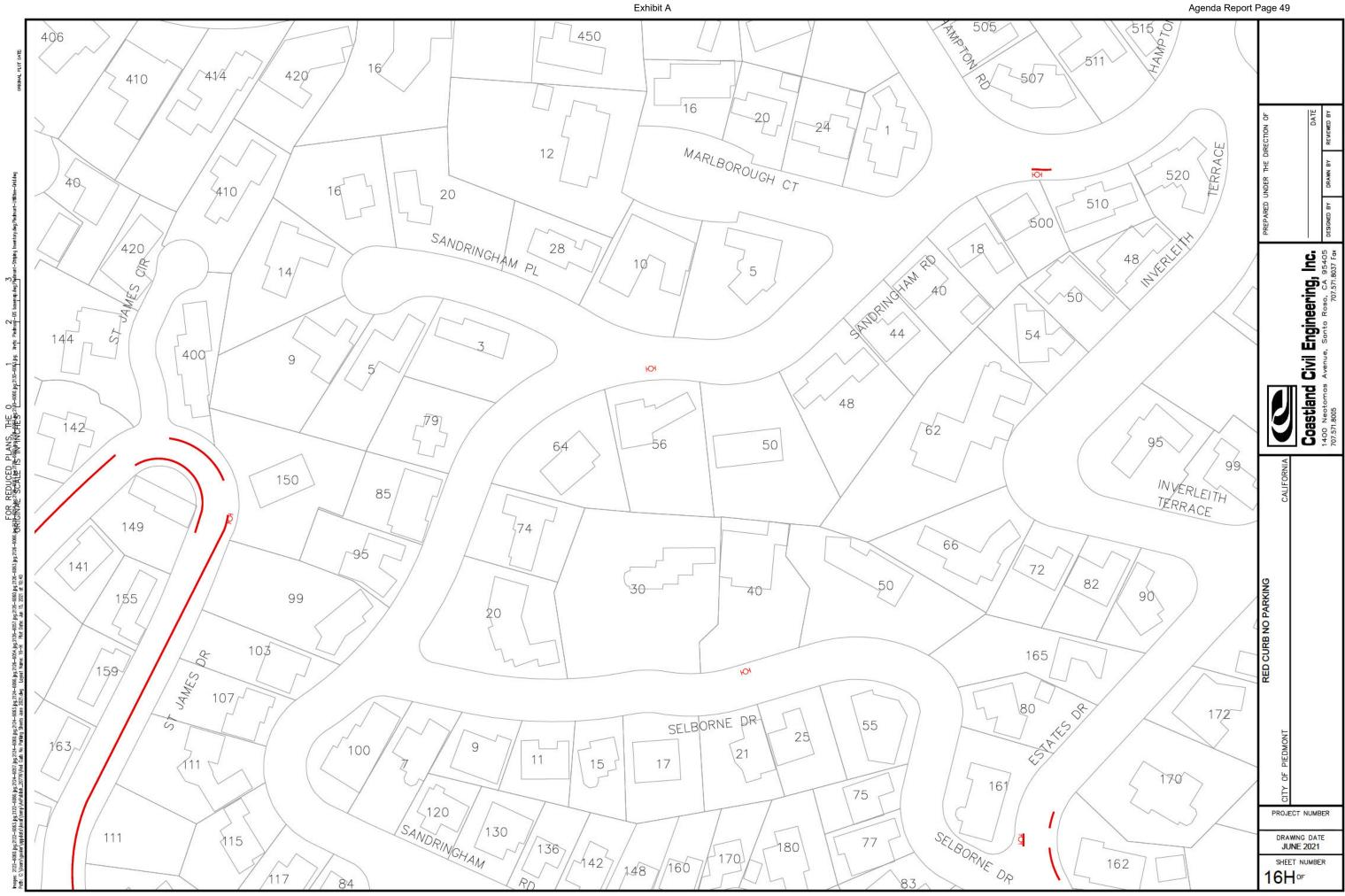


Exhibit A

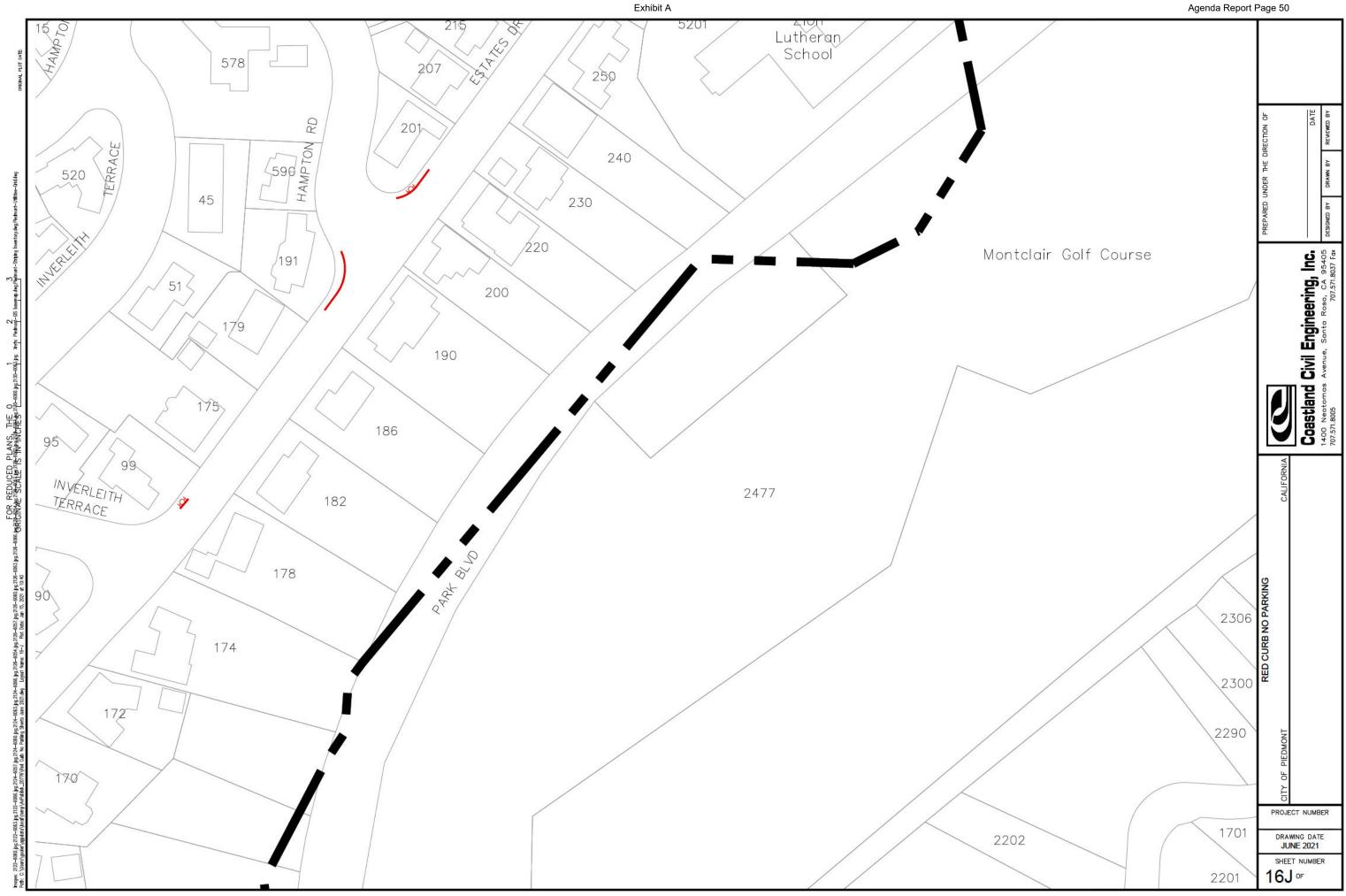
Agenda Report Page 47



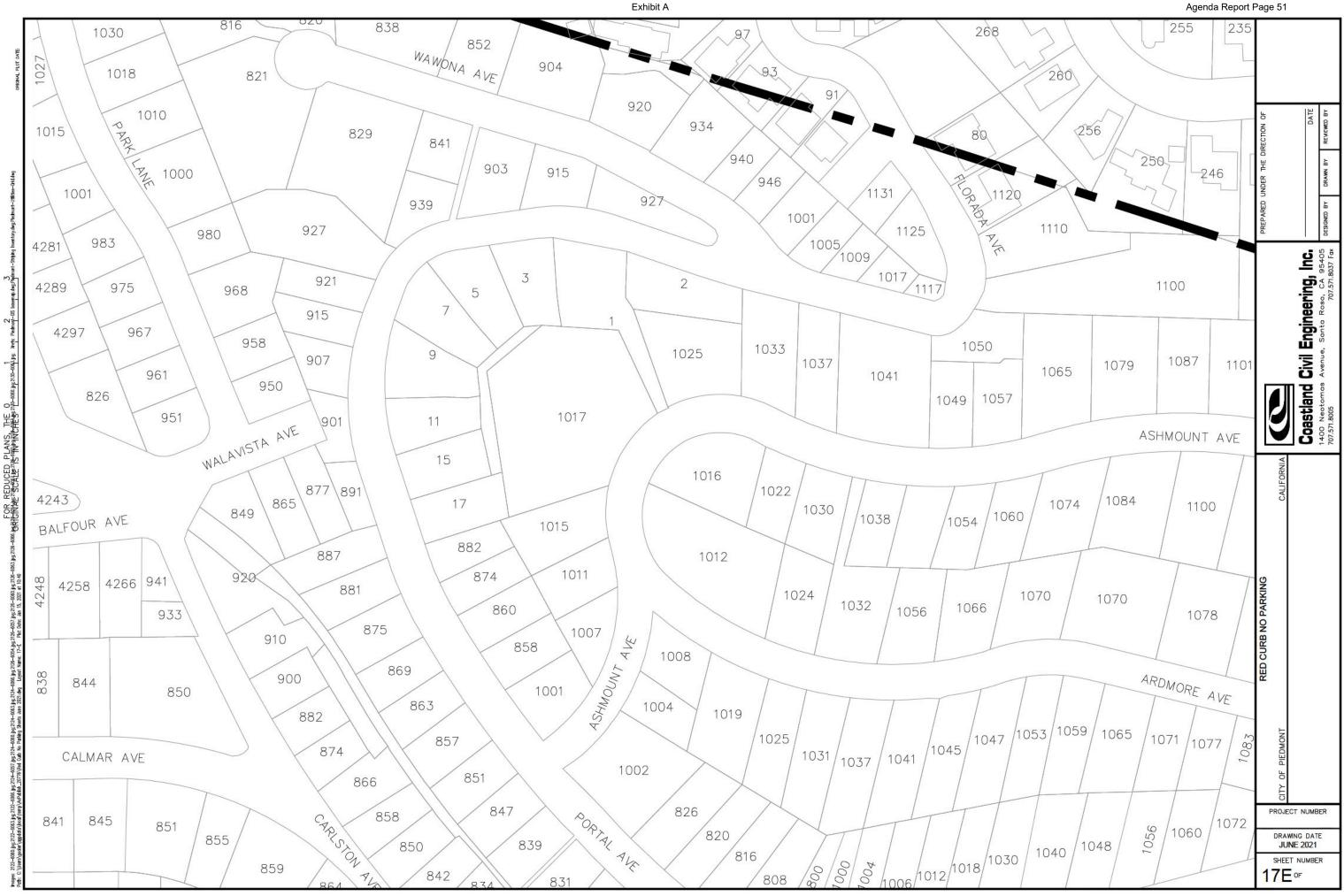
Agenda Report Page 48



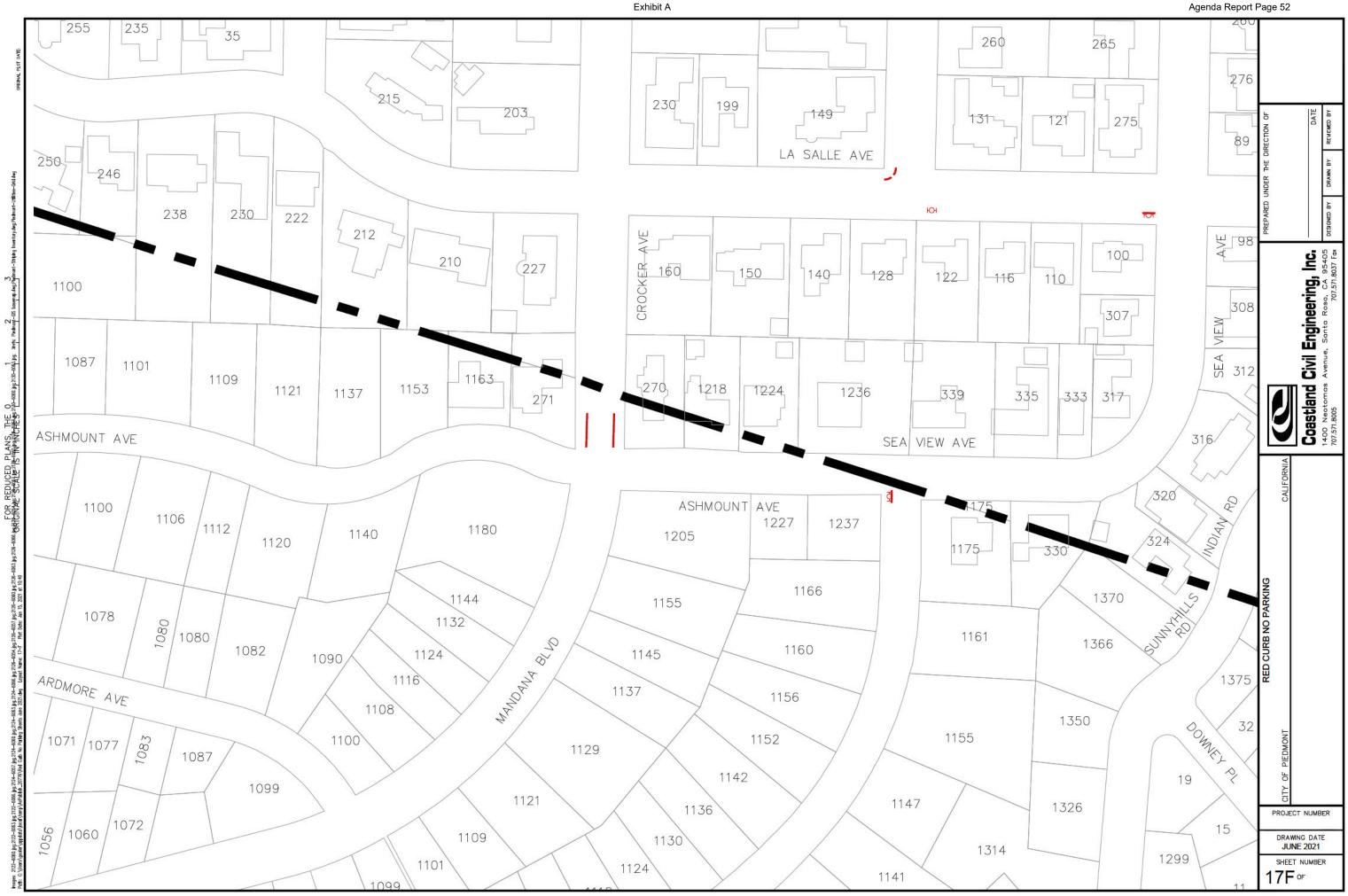
Agenda Report Page 49



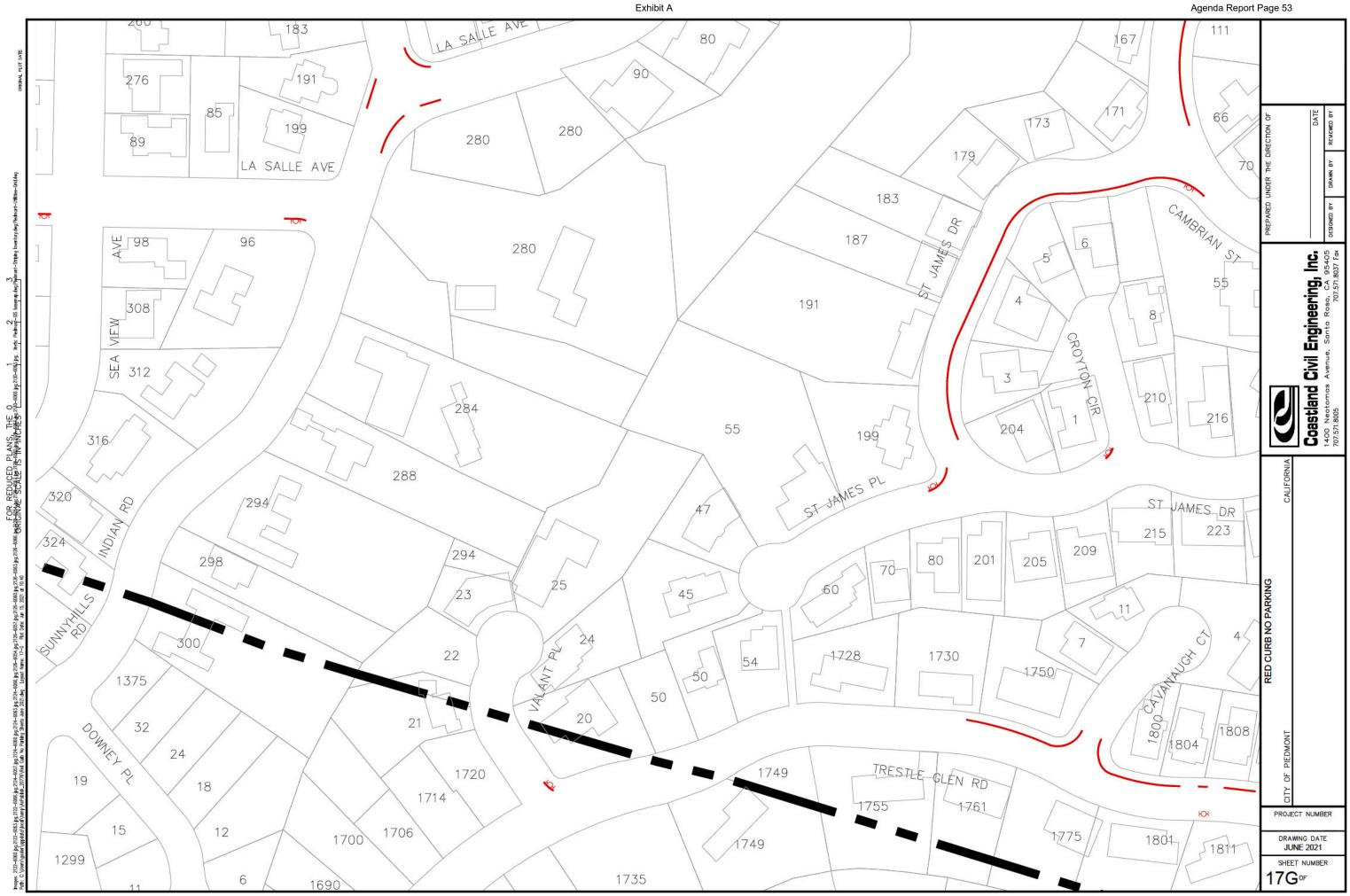




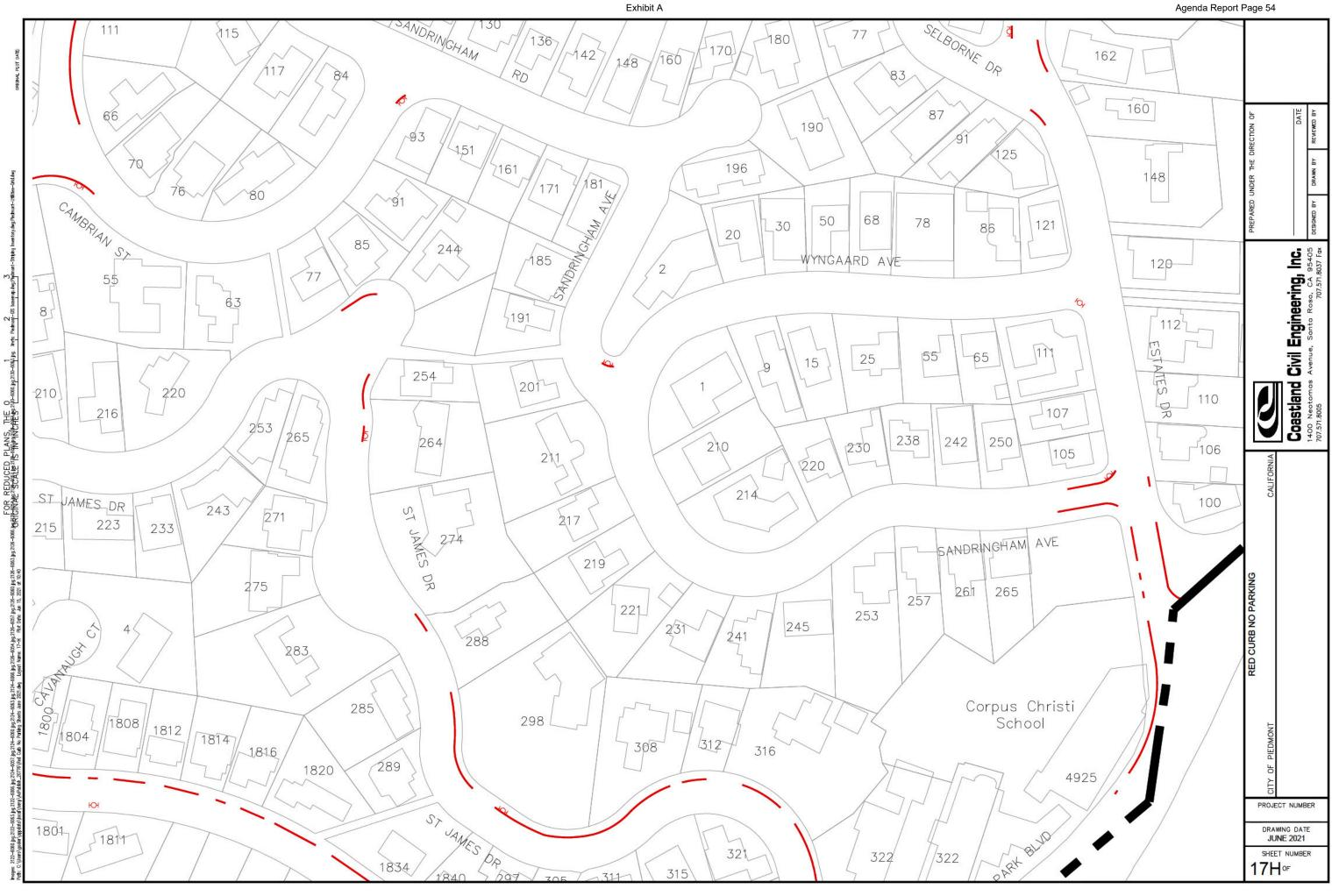
Agenda Report Page 51



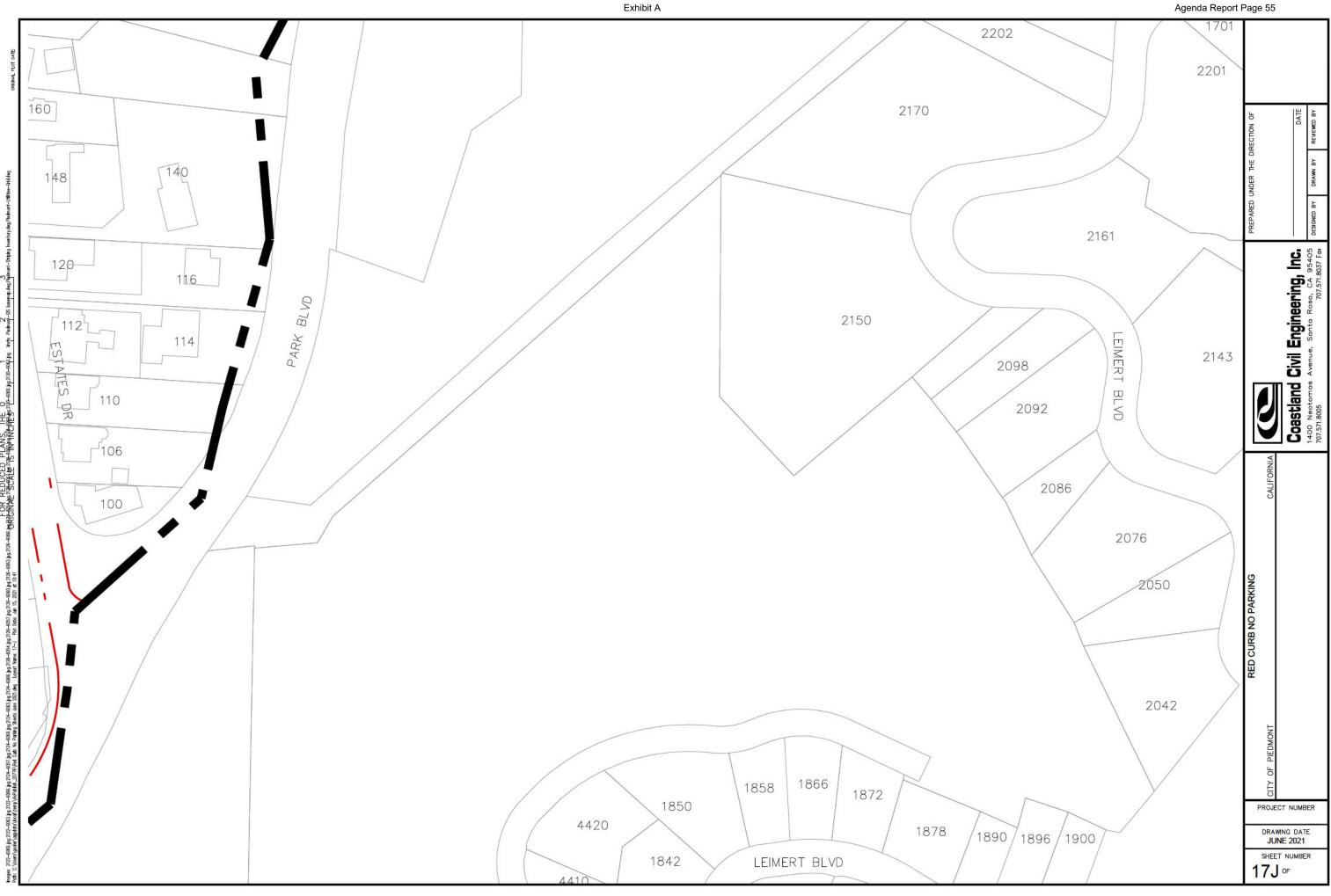
Agenda Report Page 52



Agenda Report Page 53

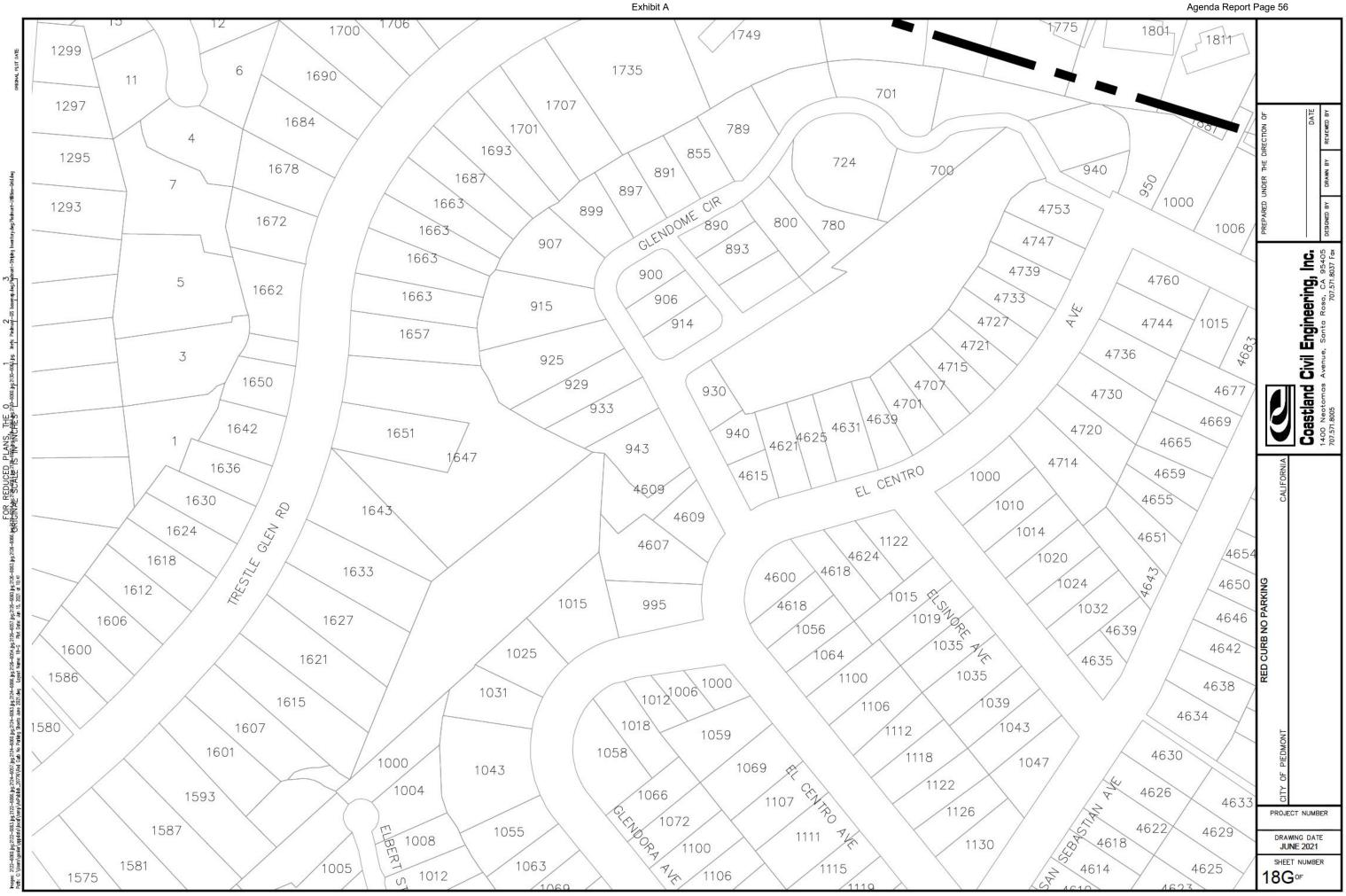


Agenda Report Page 54



806.85.RFOR REDUCED PLANS, THE 0 806.85.RFRMer:35.CALPE:315.64.N9RKPHE45.52.PD-308.192.320-401.192.3475.PD-321.20-402.192.

Agenda Report Page 55



Agenda Report Page 56

